Packet for Drainage District #1

11 Apr 1921 Petition to organized Drainage District #1

Exhibit A – Tax roll, 1920; Exhibit B – List of Non-Residents; Exhibit C – Undertaking

11 Apr 1921 Hearing scheduled

14 Apr 1921 Notices Mailed

13 May 1921 Oregon Short Line Railroad - Protest for exclusion of land from Drainage District #1

23 May 1921 Resolution to organize Drainage District #1 approved

1922 Election to determine whether or not bonds of the said district in the sum of \$125,000 should be issued and sold.

Election packet 1

Receipt of election materials

County Assessment Roll, 1921

Registration Affidavits

Affidavits Challenged

Official Poll Sheet

Official Tally Sheet – Results 39 votes in favor – 41 votes against

Oath of Judges of Election

Election packet 2

Official Ballots

1931/1939 Loan register for packet

BEOFIE THE BOARD OF COUNTY COMMISSIONERS
Cache County, State of Utah.

In the matter of the organization of a drainage district to be known as the Cache County Drainage District, No. 1, in Cache County, State of Utah.

E E T I T I O N

To the Honorable Board of County Commissioners in and for the said Cache County, State of Utah:

Your petitioners respectfully submit the following:

- (1) That your petitioners comprise more than one-half of the owners of title or evidence of title to lands within the area proposed herein to be organized as a drainage district in the name of the Cache County Drainage District, No. 1, in Cache County, State of Utah, and that they own and control more than one-third of the area proposed to be included in the organization, which lands are susceptible of reclamation by drainage, and your petitioners desire to provide for the reclamation of the said lands included within the area as hereinafter bounded and described.
- (2) The lands which your petitioners desire to have included within the proposed drainage district are situated in the
 said county of Cache, State of Utah, and the boundaries of the proposed district are as follows:

Beginning at the northeast corner of Section 10, Tp. 14
No., Range 1 W., Salt Lake Base and Meridian, thence south one mile;
thence 9. 45 deg. W. 3734 feet, to the center of Section 15, thence
south one mile to the center of Section 22, thence S. 45 deg. E.
3734 feet to the southeast corner of Section 22, thence south one.

half mile to the east quarter corner of Section 27, thence west one and one-fourth miles, thence N. 45 deg. W. 3734 feet to the southwest corner of the southeast quarter of the southwest quarter of Section 21, thence north three and one-half miles to the southwest corner of the southeast quarter of the northwest quarter of Section 4, thence N. 18 deg. 25 min. E. 4177 feet, thence east one-half mile, thence south three-quarters mile, to the north quarter corner of Section 10, thence east one-half mile to the point of beginning, inclosing an area of approximately 3900 acres; and a more particular description of the lands proposed to be included within the boundaries of the proposed drainage district as follows:;

The southwest quarter and the south half of the northwest quarter of Section 3, Tp. 14 No., R. 1 W., salt Lake Base and Meridian; the southeast quarter, the east half of the southwest quarter, the southeast 7 acres of the northwest quarter and the southeast 53 acres of the northeast quarter of Section 4; the east half and the east half of the west half of Section 9; all of Section 10; the west half and northwest half of the northeast quarter of Section 15; the east half and the east half of the west half of Section 21; the west half and the southwest half of the southeast quarter of Section 22; the north half of Section 27; the northeast 140 acres of the northeast quarter and the northeast 20 acres of the northwest quarter of Section 28.

(3) The starting points, routes and termini and general description of the proposed drainage system are as follows:

A main drain beginning at the culvert under the O. S. L. Railroad just north of Trenton, Utah and following the Ransom Slough, northwest and north through Sections 27, 28, 21, 16, 9 and 4 to a



point near the center of Section 4, Tp. 14 N., R. 1 W. Salt Lake Base and Meridian.

The necessary laterals and interior drainage.

The laterals and interior drainage lines are to be covered clay tile drains. As much as possible of the main drain is to be covered clay tile drain but wherever the grade is insufficient or the required capacity too great, the drain is to be an open canal.

- equalized county assessment roll for the year 1919 being the roll next preceding the presentation of this petation for the organization of the said drainage district, as shown by the records and assessment roll in the office of the county assessor of Cache County, State of Utah, as evidence of the ownership and title to said described lands, which said copy of said assessment roll is attached hereto, marked "Exhibit A" and made a part of this petition.
- (5) Your petitioners herewith append an affidavit giving a list of non-residents who own land within the boundaries of the proposed district together with their places of residence when known, and where not known, stating the fact and that upon diligent inquiry they could not be ascertained, which said affidavit is attached hereto, marked "Exhibit B" and made a part of this petition.
- (6) Your petitioners herewith present an indeminity bond in the sum of \$2,000 which is equivilent to 2 percent of the estimated cost of the proposed drainage work, conditioned for the payment of any organization, preliminary and other lawful costs, in the event that this petition is denied or that, upon investigation, it is found that the cost of improvement will be in excess of the benefits to be derived, thereby necessitating the dismissal of the proceedings, which said indeminity bond is attached hereto, marked "Exhibit C" and made a

- 0-



+

part of this petition,

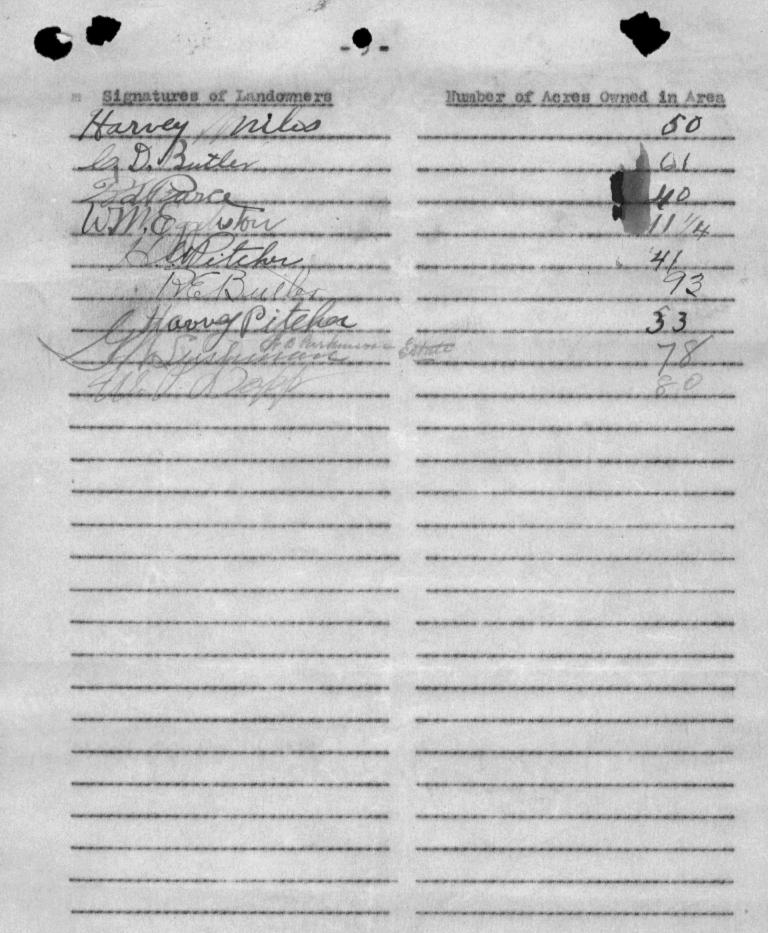
Wherefore, your petitioners respectfully pray as follows:

- (1) That pursuant to the provisions of Chapter 95 of the Session Laws of Utah, 1913, and amendments thereto, the land above described and bounded be organized into a drainage district to be known as Cache County Drainage District, No. 1, in the County of Cache, State of Utah, that said lands may be drained and reclaimed and protected.
- (2) That your honorable body fix a time and place for a hearing on this petition, and that due and legal notice of the time and place for a hearing upon said petition and the purpose for which the petition will be heard, be given as required by law, to all parties interested.

Your petitioners further pray that the said petition be granted; that the proposed drainage district be organized as a body corporate and that three drainage supervisors be appointed as provided by statute.

| Signatures of Landowners | Number of Acres Owned in Area |
|--------------------------|-------------------------------|
| E Bergeson | Seventy - one |
| geter m Veibell | Twenter |
| 5K Frechleton | Thirt |
| Lewis Bingham | Forty 9 |
| Hay Binglin | Thirteen |
| Mary Smallown | - Twenly nine |
| Low Japan | - Our Hundred |
| Teorge Troseth | Feft new. |
| | |

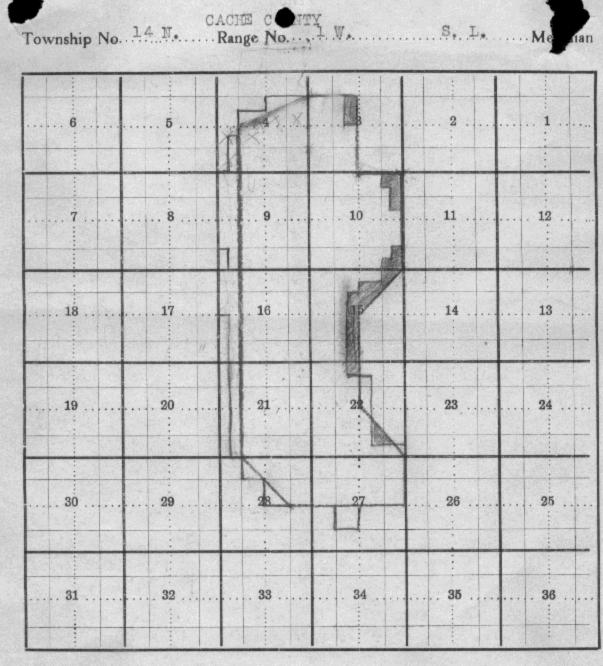
Signatures of Landowners Number of Acres Owned in Area Thank & Hunter Que half acre a.Z. Selayson Fifteen 240 E. 3 " north. Olden Seants. Twenty tacre Edward Clayson Fourty 1 cres outly acres. non 91 95 Kmith Tarden about fent



J. M. Griffiths 7060 Total

bache bounty Drainage District

Filed april 11th 1921 W.H.Chugg. blerk.



COURIER PRINT. HYRUM

Scale 5280 feet to an inch

EXHIBIT "A"

CERTIFIED COUNTY ASSESSMENT ROLL.

of

PROPOSED CACHE COUNTY DRAINAGE DISTRICT NO.

in Cache County, State of Utah, for the year 1920.

| Name of Owner All | Description of Parcel in Tp.14 N.Rg.1 W/S.L.M. | Acreage | Assessed Valuation |
|----------------------------|---|---------|-----------------------|
| Wm. D. Hansen | SE4 &triangular 2 SW4 Sec. 3 | 68 | 7310 |
| Coveville, /Henry H. Allen | Part SW4 NW4 Sec. 3 | 8 | 1530 |
| O.S.L. Rt. of Way | H H H H | 4 | |
| Borenzo Sorenson | Pt. SW4 SW4 . " " | 222 | 4210 |
| Wm. P. Dopp | sw ⁴ sec. 3' | 100.90 | 17850 |
| Amalgamated Sugar Co. | 1. SE4 SW4 Sec. 3. | 24 | 4393 |
| R. O. Hatch | 10. N ² ME ⁴ Sec. 10 | 11.25 | 1406 |
| H H H | W2 NE3 " " | 45.30 | 7055 |
| M. C. Naegle | N2.NE4 Sec. 10 | 6.75 | 844 |
| и и и | SW ⁴ NE ⁴ Sec.10 | 25.10 | 3840 |
| Wm. Nielson | ME 4 and SE4 ME 4 Sec. 10 | 55 | 7375 |
| _Edward Nielson | SE4 NE4 Sec. 10. | 15 | 2850 |
| Gilbert J. Baker | 11W4 SE4 " " | 30 | 5735 |
| - n n | sw4 se3 " " | 30 | 3785 |
| Oliver Nielson) | | | |
| Alvin ") Orson ") | SE ⁴ Sec. 10 | 50 | 8615 |
| Jessie G. Freckleton | SE ⁴ " " | 50 | 8615 |
| Wm. B. Parkinson | N ² SW ⁴ Sec. 10 | 38.5 | 7365 |
| A. D. Gudmanson | H H H H | 38.5 | 7365 |
| Melvin H. Buttars | g ² " " " | 74 | 14150 |
| O.S.L. R.R. | sw ⁴ " " | _ 3 | |
| 0 0 0 0 0 | my ⁴ " " | 7.18 | |
| Melvin H. Buttars | 11W ⁴ " " | 27 | 5170 |
| Alfred Jensen | 0 0 | 116.94 | 22365 |
| Louis Troseth | n n n | 2 | 385 |
| Anderson & Sons . | 1 1 1 | 11 | 190 |
| A. J. Done | 0 | V | 385 |
| Jes. H. Smith | 11 11 | 1 | 190 |

| Name of Owner Lewiston, Ut. | Description of Parc | el | Acreage V | ssessed aluation |
|--|--|--------------------|-----------|---------------------|
| Lewiston, Ut. Mariam Dopp | NW triangular 2 NE | 4 Sec. 15 | 80 | 2720 |
| Edward H. Kempt | " " half SW4 " | 11 11 | 12 | 6'12 |
| Wm. D. Goodwin | sw ⁴ | 0 0 | 154 | 20675 |
| 0.S.L.R.R. | u . | 0 0 | 6 | 830 |
| | 11W ⁴ | 11 11 | 6 | 830 |
| Særah Pearce | NWC NW4 NW4 | 11 11 | 5.87 | 1125 |
| C/o E.J.Cole | MV4 MV4 | n n | 23.46 | 2370 |
| Walter M. Eggleston | n de constant de la c | | 11.25 | 1515 |
| John H. Pearce | NE4 NW4 | n n | 20 | 3865 |
| Frank A. Bybee | 11 11 | п 11 | 35.46 | 5920 |
| C/o W.R.Smith David L. Kerr | s ² my ⁴ | n 0/ | 57.35 | 6245 |
| Andrew M. Simmonds | N ² NW ⁴ | Sec. 22 | 76.95 | 12810 |
| " C. " | g ² " | 11 II | 76.95 | 14720 |
| O. S. L. R.R. | MV ⁴ | -11 11 | 6.10 | |
| 11 11 11 11 | sw ⁴ | 11 11 | 7.62 | |
| Huldah Peterson | nw ⁴ sw ⁴ | 11 11 | 37.79 | 7225 |
| Jos. Fife | NE 4 SW4 | и п | 39.16 | 7.490 |
| Brigham Benson | sw4 and sE4 sw4 | n u | 75.43 | 10330 |
| A. J. Hill | SW triangular SE | n n ₀) | 30 | 2430 |
| Albert Brough | n n n n | n <u>p</u> | | 3425 |
| Cache County | n n n n | 11 11 | 4.1 | |
| Joseph Wood | SW " half"SE4 | STE 4 " " | 20 | 1360 |
| # # | NW ⁴ and NE ⁴ NE ⁴ | Sec. 27 | 80 | 2720 |
| n , , , , | sw ⁴ NE ⁴ | n n | 40 | 4900 |
| (Deceased) Heirs of Sarah Lewis | SE ⁴ NE ⁴ C/oJos.Woo | od II II | 40 | 2295 |
| O. S. L. R. R. | mv ⁴ | n 11 | 6.1 | |
| Brigham Benson | my4 | 11 11 | 153.9 | 22330 |
| | nw ⁴ ne ⁴ s | Sec. 28 | -9 | 1215 |
| Mary Hansen | | | | 1405 |
| H. K. Hoff Lewiston, Ut. | me 4 NE 4 | | 10 | |
| Carroll & Leo Pullum Logan, Ut. | ME NE | 11 11 | 15.8 | 3035 |
| Annie M, Hill | | n n | 17.12 | 3264 |
| Floyd L. Pullum | | | | 190 |
| Mary Hansen Butte, Montana Freddie Pullum | E ² ′sE4′NE4 | 11 11 | 20 | 2065 |
| Freddie Pullun | 10 | | 20 | 2850 |

| Name of Owner | Description of Parcel | | Acreage V | ssessed aluation |
|-------------------------------|---|----------|-----------|---------------------|
| John H. Griffiths | ME triangular 2 SW 4NE 4S | ec. 28 | 16 | 3470 |
| H. K. Hoff | HW ⁴ NE ⁴ | 1 11 | -24 | 3432 |
| Brigham Y. Benson | NE triangular NE 4NW 4 | 1 11 | 20 | I.000 |
| Smithfield, Ut. Samuel Tout | N half ME 4 | c. 21 | 31 | 3 295 |
| David H. Creger | II II II A CONTRACTOR | r n | 49 | 6960 |
| transfer to the second | u e e e e | | | |
| Robt, Austin | И и и | 1 11 | 19.28 | 30 |
| Andrew N. Austin | g # # | 1 11 | 19.75 | 2200 |
| Wm. G. Austin | 11 11 11 | , 11 | 19.75 | 2290 |
| Adelbert Austin | 11 II II | , ,, | 19.75 | 2200 |
| Robt. Austin | All N ² SE ⁴ | j 11 | 80, | 9280 |
| Rufus E. Butler | N2 S2 SE4 | 11 11 | 40 | 13495 |
| Rufus Edgar Butler | s ² s ² sE ⁴ | 1 11 | 33.3 | |
| Henhi F. Rogers | | 1 11 | 每 | |
| Robt. Austin | | 11-11- | -2- | |
| Brigham Y. Benson | SE 4 SW | 11 11 | 36. | 2015 |
| Thos. Marriott | NE 4 SW4 | н п | 36. 7 | 1980 |
| Smithfield, Ut. Aaron J. Hill | s ² se ⁴ m ⁴ | 11 11 | 38.48 | 3090 |
| Adelbert Austin | | 11 | 19.50 | 2200 |
| Wm, G. Austin | Pt. "s2 NE4" | 11 11 | 19.50 | 2260 |
| Andrew N. Austin | и и | 11 11 | 19.50 | 2200 |
| BRAKKKKKKKK | AUTOTRACIO | 11 11 | XXXXX | |
| Ray Lamar Pearce | All me 4 me 4 s | ec.16 | 40 | 3230 |
| Smithfield, Ut. | " SE ⁴ " | 0 8 | 2 40 | 1360 |
| No record o W.D. Goodwin | " NE 4 SE 4 | 11 11 | 40 | 1360 |
| Ernest L. Butler | N SE 4 & part in SW4 | 11 11 | 11 | 895 |
| n n n | | 8 G - 10 | 50. | 4095 |
| Chas. G. Wood | | nu n | 50 | 5295 |
| Robt. Austin | s ² sw ⁴ | u 11 | 10 | 145 |
| Rufus E. Butler | u u u | n 16 | 10 | 880 |
| Andrew McCombs | er _M 2 " | a D | Á | 205 |
| John W. Pitcher | N ² SW4 and SE4 | 11 11 | 31 | 231.0 |
| Thos. Marriott | и п п п | 11 11 | 31 | 2285 |
| John W. Pitcher | INV ⁴ and NE ⁴ | n 11 | 118. 4 | 13570 |

| Name of Owner | Description of Parcel | | Description of Parcel Acrease Valuation | | |
|---------------------------------|---|--------------------|---|-----------|--|
| Chris P. Milonas | N part Sec. 16 & S p | t.Sec.9 | 60 | 4920 | |
| Ephraim Bergeson | N ² NE ⁴ | Sec.9 | 71 | 13200 | |
| Church Property | 11 11 . | 9 9 | 3 | | |
| Edward Clayson | n ² s ² ne ⁴ | а п | 40 | 6,040 | |
| .Logan, Ut. Wm. B. Parkinson | s ² s ² NE ⁴ | 11 11 | 40 | 6 040 | |
| R. O. Hatch | n ² n ² sm ⁴ | и п | 40 | 5440 | |
| Park Romney | g ² # # | 11 11 | 40 | 5440 | |
| C/o Mo.Lambros, Mary Chatwin | SE ⁴ SE ⁴ | enda II | 40 | 7335 | |
| Park Romney | s ² se ⁴ and s ² sw ⁴ | n nO | ibout 65 | 5500 | |
| Geo. D. Cardon | E2 NE4 SW4 | 11 11 | 20 | 2550 ' | |
| Logan, Ut. Cardoni Co. | W ² " " " | 11 11 | 20 | 2540 | |
| Louis Troseth | se 4 inv 4 | n 11 | 40 | 240 | |
| Geo. Troseth | NE 4 tt | u # | 39 | Waste | |
| Jas. Binghem | NEC SE4 NE4 | Sec. 4 | 12 | 360 | |
| Lewis Bingham | SEC " ," | п п | 19.1 | 290 | |
| Ray E. Bingham | S triangular half | NE 4 n | 11.5 | 355 | |
| Lewis Bingham | i g " | 11 11 11 | 15.75 | 1 495 | |
| A 11 | SE U i N | w ⁴ " " | 2.5 | | |
| Jos. W. Rawlins | SE 4 | tt tt | 108 | 15405 | |
| Ernest K. Freckleton | n , | | 30 | 1020 | |
| C/o Peter M. Viel F. L. Bair | ell / | н п | 20 | 2550- ^ | |
| Geo. Troseth | E ² SW ⁴ | 11 11 | 15.0 | 690/ | |
| Wm. Bingham | 11 11 | er 11 | 49 | 3085 | |
| B. F. Bingham | H to H | 11 11 | 3 | 380 | |
| n n ú | ne¢ sw ⁴ | 1 | 2/ | 2160 | |
| | | | Last | | |
| | | 6 | 879.00 | | |
| | | c | | | |
| | JAN | | | 100 | |
| | Mr. | | | 11. | |
| | | | | 14801 | |
| | | | | 41. | |
| | | | | | |
| | 12 | | | January 1 | |

CERTIFICATE

STATE OF UTAH COUNTY OF CACH

,Assessor, in and for the County of Cache, State of Utah, hereby certify that the foregoing assessment roll is a true and correct transcript and copy from the official county assessment roll for the year 1920 as shown by the records of my office.

In witness whereof, I have hereunto set my hand and seal at Legan, in Cuche County, Utah, this 11 day of Opil A.D., 1921.

Assessor of Coche County, Utah.

EXHIBIT "B"

BEFORE THE BOARD OF COUNTY COMMISSIONERS;

Cache County, State of Utah.

In the matter of the organization of a drainage district to be known as the Cache County Drainage District No. 1, in Cache County, State of Utah.

LIST OF MON-RESIDENTS

Following is a list of non-residents who own land in the area proposed to be organized as a drainage district to be known as Cache County Drainage District No. 1, in Cache County, State of Utah, together with their places of residence, where known, and in the event that the places of residence of any non-residents are not known, an affidavit setting forth that upon diligent inquiry, the places of residence could not be ascertained:

Names of Non-Residents.

Addresses.

Freddie Pullum

Butte, Montana

STATE OF UTAH) ss.

sworn, hereby certify that the foregoing is correct and that in the event that the places of residence of any non-residents are not given, upon diligent inquiry such places of residence could not be ascertained.

Subscribed and sworn to before me this 14th day of april.

Motery Public,

My commission expires June 16th, 1923.

Petition for Question of: Question of: Questionage of Dist: No. 1.

| STATE OF THE PARTY. | THE RESERVE OF THE PARTY OF THE |
|---------------------|--|
| FILED | 11 april 1021 |
| | Will Cherry a |
| | 08m, 10/2 |
| www.usomit.Phys | DEFUT OFRE |
| - | |

RECORDED IN BOOK __ AT PAGE __

BEFORE THE BOARD OF COUNTY COMMISSIONERS Cache County, State of Utah.

In the matter of the organization of a drainage district to be known as the Cache County Drainage District No.______in Cache County, State of Utah.

UNDERTAKING

Whereas, N.C. Butler and 45 others have filed with the Board of County Commissioners of Cache County, State of Utah, their petition praying for the organization of a drainage district in Cache County, State of Utah; and,

Whereas, the estimated cost of the proposed improvements in said proposed drainage district is \$ 25.00 per acre for approximately 4000 acres of land, and 2 per cent of this total estimated cost is \$ 2000.00.

Now, therefore, we, the undersigned residents of <u>Cache</u> County, State of Utah, in consideration of the premises, jointly and severally undertake in the sum of <u>Cache</u> and promise and undertake that the condition of this Undertaking shall be to the effect that if the said Board of County Commissioners upon or after the hearing of said petition, shall find no merit in the petition or shall find that the cost of the proposed improvement, or improvements, shall be in excess of the benefit, or benefits, to be derived therefrom, that the petitioners will pay all costs of preliminary surveys and for the publication of notice, and such other lawful expenses as may have been incurred by the Board of County Commissioners, to which amount we acknowledge ourselves wointly and severally bound to said Board of County Commissioners.

STATE OF UTAH) ss.

REButter, Melvin HeButters 34 H. K. Hoff sureties, whose names are subscribed to the above Undertaking, being severally sworn, each for himself says that he is a resident and householder in the said State and County and is worth the sum in said Undertaking specified as the penalty thereof, over and above his just debts and lia-

Subsoribed and sures Quine 16

Undertoken

Whitehung of Miller OLERK

AT PAGE

REFORE THE BOARD OF COUNTY COMMISSIONERS

Cache County, State of Utah.

In the matter of the organization of a drainage district to be known as the Cache County Drainage District No. 1, in Cache County, State of Utah.

AFFIDAYIT

| STATE OF UTAH) ss. |
|--|
| COUNTY OF CACHE |
| RE Butler and Melvin H Butters and |
| H. H. Hoff. each being first duly sworn, upon oath do |
| severally, and not one for the other, depose and say; I am a signer of |
| the petition to the Honorable Board of County Commissioners for backer |
| County, State of Utah, praying for the organization of Cache County |
| Drainage District No. 1. and praying for other things necessary to and |
| in the organization of the said District, signed by R.E. Butler |
| and 45 others, bearing date of Apr. 11th 1921, and filed |
| with the County Clerk of Cache County, State of Utah, the 11th |
| day of april 1921, I am acquainted with the locality of said |
| proposed district; said petition is signed by a majority of the owners |
| of title to lands within said proposed District who own at least one- |
| third in area of the lands proposed to be affected by the work of drainage |
| by said District. |
| meloin Hauthan |
| |
| Subscribed and sworn to before me this 14th day of april |
| A. D., 1921. |
| Mt.Chugg. |
| O with and 2 |
| My commission expires June 16th, 1923 |
| |
| |

AT PAGE DEPUTY OLERIC · 011003 A Committee composed of R. E. Butler, H. K. Hoff and Melvin H. Buttars presented a written petition on behalf of said R. E. Butler et al., by more than a majority of the land owners owning more than a majority of the land within the pr posed Drainage District to be known as the Cache County Drainage District #1. On motion of Commissioner Murray seconded by Commissioner Hyer it was ordered that the petition as presented by the Committee be accepted and filed by the Clerk. Thereupon Commissioner Murray moved the adoption of the follow-Resolution:

RESOLUTION

Whereas, R. E. Butler et al., have this day filed withthe County Commissioners a Petition in due form by a majority of the land owning a majority of the lands in the proposed Irrigation District and praying for the creation of a Drainage District to be known as Cache C Ounty Drainage District #1 which petition contains a general description of the work proposed and a particular description of the proposed boundaries of the District to gether with a list of the land owners and the amount of land owned by each and their place of residence together with a Undertaking in the sum of \$2000.00 being 2% of the estimated cost of the proposed improvements in the said Drainage District in the manner and form required by law.

Now, therefore in consideration of the premises it is hereby ordered that Thursday the 19th day of May at 10 o'clock A' M. at the Commissioners Room in the County Court House in Logan C ity, Cache County, Utahm at a Special meeting of the County Commissioners be and the same is hereby fixed as the time and place for the hearing of the said petition or for any contests thereto on the part of any land owners within the said District and that the Clerk of Cache County, Utah, shall give notice of the time and place of the hearing by publication in the Logan Republican a tri-weekly newspaper printed and published in Logan, Cache County, Utah, for at least three weeks, the last date of publication shall be one week before the date of hearing and by posting a copy of the said notice at

the front door of the county court house in Cache County, Utah, and in at least three public places in the proposed District, and the form of the said notice shall be substantially as follows:

The motion of the adoption of the said Resolution was seconded by Commissioner Hyer and unanimously passed.

Dated this 11th day of April A. D. 1921.

Attest: MH. Ghugg

Harman Chairman

Commissioner

Commyssioner.

Resolution of County Common

| - | april 11 102/ |
|--|---------------|
| FILED | 1 In 11 Chang |
| description of the same of the | C. Miles |
| troupontoiso/felien | DEPUTY CLERK |

RECORDED IN BOOK

AT PAGE .

NOTICE

Before The Board of County Commisioners Cache County, State of Irrah

In the Matter of the Organization of dvainage system and proposed works The Cache County Drainage Dis- and terminal or termini of the said-drains and proposed works are as trict No. 1, in Cache County, State follows: of Utah.

TO ALL PERSONS INTERESTED

Notice is hereby given that the petition of R. E. Butler and fortyfive others, praying for the organization of a drainage district, to be known and named as Cache County Drainage Distict No. 1, in Cache County, State of Utah, was presented to the Board of County Commissioners of Cache county, State of U.ah. on the 11th day of April, A. D. 1921, and was filed with the County Clerk of said Cache County, in the courthouse building in Cache county, State of Utab, at Logan City on the 11thday of April A. D. 1921, and lithday of April A. D. 1921, and said petition is now on file in the office of the said Conty Clerk.

The boundaries of the land proposed to be included in said proposed Drainage District are described as

follows, to-wit:

Beginning at the northeast corner of Section 10, Ty. 14 N., R. 1 W., Salt Lake Base and Meridian, thence south one mile, thence S. 45 deg, W. 3734 feet to the center of Section 15. thence couth one mile to the center of Sections 32 thence S. 45 deg. E 3784 feet to the southeast corner of Section 22, thence south one-half mile to the east quarter corner of Section 27, thence yest one and one north three and one-half miles to the idence in regard thereto.

southwest corner of the southeas:

Quarter of the northwest quarter of Cache County Utah, this 16th day of April A. D. 1921.

Witness my hand at Logan, in Cache County Utah, this 16th day of April A. D. 1921. Section 4, thence N. 18 deg. 25 min. E. 4177 feet, thence east one-half mile, thence south three-quarters mile to the north quarter corner of Section 10, thence east one-half, mile to the point of beginning, enclosing an area of approximately 2900 acres. and a more particular description of the lands proposed to be included in the boundaries of the proposed drain age district is as follows:

The southwest quarter and south half of northwest quarter of section 3, Tp. 14 N., Ry 1 W., Sait Lake Base and Meridian; the southeast quarter the east half of the southwest quarter, the southeast 7 acres of the northwest quarter and the southeast 53 acres of the northeas; quarter of section 4; the east half and the east half of the west half of Section 9; all of Section 10; the west half and the northwest half of the northeast quarter of Section 15; the

and the east half or the west half of Section 21; the west half and the southwest half of the southeast quarter of Section 22; the north half of Section 27; the northeast 140 acres of the northeast quarter and the northeast 20 acres of the northwest quarter of Section 28.

The starting point or points of said a Drainage District to be Known as and drains, and the route, or routes.

A main drain beginning at the culvert under the O. S. L. Railroad just north of Trenton, Utah, and following the Ransom Slough, northwest and north through Sections 27 28, 16, 9 and 4 to a point near the center of Section 4, Tp. 14 N. Rg. 1
 W. Salt Lake Base and Meridian.
 The necessary laterals and interior

drainage.

The laterals and interior drainage lines are to be covered clay tile drains. As much as possible of the main drain is to be covered clay tile drain but wherever the grade is in sufficient of the required capacity too great the drain is to be an open canal.

The purpose of organizing he said district is to construct drains for the reelamation and protection of lands

The said petitioners will ask for a hearing on said petition and will request that the same be granted at the special meeing of the said Board of County Commissioners to be held on the 18th day of May, A. D. 1521 at the bour of 10 schook a am., or as soon thereafter as they can be heard at the courtbouse of Cache County in Logar, Clab and on the hearing of said petition all parties interested and through or upon whose land any of the proposed work may be constructed or whose land may be Section 27, thence west one and one damaged or benefitted thereby, may fourth miles, thence N. 45 deg. W. appear and contest the necessity or 3734 feet to the southwest corner of the southeast quarter of the south part thereof, and contestants and pewest quarter of Section 21, thence titioners may offer any competent everythere and one half miles to the

W. H. CHUGG,

County Clerk of Cache County, Utah

In the matter of the organization of a drainage district to be known as the Cache County Drainage District No. 1, in Cache County, State of Utah.

Proof of Mailing Notice.

I, Lillian McCullochreing first duly sworn on oath say, that I am a citizen of the United States, over twenty-one years of age; that on the 14 day of April A.D., 1921.

I mailed full, true and correct copies of the annexed notice, by depositing the same in the U.S. Postoffice, at Logan Citym Utah, postage prepaid to the following named persons and addressed to wit:

| Cardon Co., | Logen, Utali, |
|---------------------|------------------|
| Anderson Jumber Co. | Logen, Whah |
| J. H. Kinkbride | Smithfield, Uteh |
| A. D. Gudnensen | Logan, Utch, |
| Freddie Pullum | Butte, Montana |
| | |
| | |
| | |
| | |

Subscribed and sworn to before me this 14 day of april,
A.D., 1921.

County Clerk Cache County, Jotan.

AFFIDAVIT

STATE OF UTAH) COUNTY OF CACHE)

My commission expires

I, BE Butler, being first duly sworn, under oath, depose and say; That on the 16 day of april, A.D. 1921, by order of backle, County Clerk of Cache County, State of Utah, I posted three (3) notices, "To All Persons Interested", such notices being to property owners within the proposed Cache County Drainage District No. ____, informing them of the date on which a hearing would be given by the Board of County Commiss2042 of Compiled
ioners at Logow, Utah, as required by Sections 3 and 4, of
Source With 1917 co amended by Chipter 4/1 Compiled to Sessions
Shapter 95 of the Sessions Laws of Utah, 1913.

Source With 1919.

The places within the boundaries of said drainage disone at the gate of arralgamated Sugar one at Post office Cornish Un Falctory and one at Post office Frenton Ut all within the proposed boundaries of said district. Subscribed and sworn to before me, WHChinga a Notary Public at Logaw, Cache county, Utah, of this 16th day of april A.D., 1921. June 16th, 1923.

PROTEST

IN THE MATTER OF THE PROPOSED ORGANIZATION)
OF CACHE COUNTY DRAINAGE DISTRICT NO. 1.

APPLICATION FOR
EXCLUSION OF LANDS
FROM SAID DRAINAGE
DISTRICT.

To the Honorable Board of County Commissioners of Cache County, Utah.

The undersigned respectfully petitions and requests your Honorable Board to exclude from the above entitled Drainage District the following described tracts of land owned by the findersigned and situated in Cache County, State of Utah, to-wit:

All that portion of the right of way of the Oregon Short Line Railroad Company located in Sections 3, 10, 15, 22, and 27 In Township 14 North, Range 1 West, S.L.M.

All the land hereinbefore described is used by the Oregon Short Line Railroad Company as a right of way and cannot and will not be benefitted by being included in a Drainage District and therefore should not be included in Cache County Drainage District No. 14 and should not be assessed any damages by reason of the organization of said district.

Dated, Salt Lake City, Utah May 11, 1921

OREGON SHORT LINE RAILROAD COMPANY

Tax Agent

Logan, Utah, May 13th 1921

I hereby acknowledge receipt of the above protest.

County Clerk Cache Co.

Note:

County Clerk will please sign both copies; keep one and return one.

To the charged of the type County To the thurse of Japhe

your Honor old I and I sould be the first of the shiftles britished in the forest of the shiftles britished in the forest of the following a sar bed troom: 1900 300 300 000 by the shiftles and situated in laste Jourts, 1916 35 uses, re-wit:

Inort -ine Reilrowd Co. or y located in incline a, 10, 15, 22, and 20 In Township le sein, 2 -80 I e 2, 2.1.

Tragon Church ine seilrosa - comment as a signe of mey ama usumot fragon thurs ine seilrosa - comment as a signe of mey ama usumot full will in the Printed ty helms included in a Irsinage Tielrist frag thereford in the included in section vounty Drainage fragitation for the accommend any famages by retaining fraction for the accommend any famages by retaining fractions.

Dased, 2215, 1813, -187, Utak

OREADN SATISF LINE SAILTOAD COEPANY

Locan, dtan, 2 124 12 14 1021

I meraly auknowies a restrict of the wiske probest.

More:

Joseph cation

goarty when with others it who be orpies week and return one.

RESOLUTION

Whereas, a petition of the majority of the land owners owning majority of the land in the proposed Cache County Drainage District Number 1, on the 11th day of April, 1921, duly filed in this office their petition in the manner and form prescribed by law requesting the creation of the said Drainage District, and,

Whereas, the County Commissioners thereupon fixed the 19th day of May, 1921, as the date for hearing the same and caused due and legal notice of the said hearing to be given, and,

Whereas, on the said day this Board met and examined the said petition and heard the evidence concerning the same and thereupon adjourned the said meeting until this 23rd day of May, 1921, and during the said time said Board of County Commissioners visited the said proposed Drainage District in person and examined the same.

NOW THEREFORE BE IT FURTHER RESOLVED, as follows:

1. That the Board of County Commissioners of Cache County, Utah, hereby find that the total number of land owners within the said proposed District is seventy-seven and the number of signers on the said petition is forty - five and that the total number of acres of land within the proposed district is 3879 acres and that the signers of the said petition are the owners of 2060 acres of land in the said total and that the petition is made by a majority of the land owners within the proposed Drainage District owning majority of the lands therein; that no objections to the creation of the said District were made by any of the land owners therein and no requests to change the boundaries of the said District were made and that the proposed Drainage System and other works are necessary and useful for the Drainage of the lands proposed to be drained thereby for agricultural and sanitary purposes and conducive to

to the public health and welfare.

- 2. That there is hereby created a Drainage District to be known as and the same is hereby named, Cache County Drainage District Number 1 and the boundaries of the same are hereby fixed and described as fully set forth in the form of proclamation herein.
- 3. That the following named persons be and they are hereby appointed supervisors of the said Drainage District for the respective terms set opposite their names:
 - R. E. Butler, Cornish, Utah, for the term of 3 years. Melvin H. Buttars, Cornish, Utah, for the term of 2 years. Lorenzo Sorenson, of Cornish, Utah, for the term of 1 year.
- 4. That the said Board of Supervisors shall before entering upon the duties of their office, take and subscribe to an oath faithfully to discharge the duties without favor or partiality, and to render a true account of their doings to the County Commissioners by whom they are appointed, whenever required by law or order of the commissioners, which oath shall be filed with the clerk and shall each execute an official bond to the District in the sum of \$1000.00, hereby fixed by the County Commissioners as a reasonable bond to be furnished by such supervisors, which said bond shall be in the form prescribed by law for the official bond of County Officers.
- 5. That this Board within 10 days after passage of this resolution shall publish in the manner prescribed by law, in the Logan Republican, a tri-weekly newspaper published in Logan City, Cache County, Utah, for at least 10 days its proclamation made herein and the said County Commissioners hereby make and enter in its minutes the following proclamation:

Production

Made and Given Pursuant to Order of the Board of County Commissioners of Cache County, State of Utah, entered May 23, 1921.

OFFICE OF THE BOARD OF COUNTY COMMISSIONERS COUNTY OF CACHE, STATE OF UTAH, A. D., 1921.

In the matter of the petition of

E. Bergeson, Peter M. Veibell, E. K. Freckleton, Lewis Bingham, Ray Bingham, William Bingham, Louis Troseth, George Troseth, Frank Hunter, A. L. Clayson, Elden Leavitt, Edward Clayson, John Lambros, Mrs. U. V. Smith, Clarence Smith, Marcus Smith, C. P. Milonas, Curtis Hunter, Mrs. J. W. Pitcher, J. W. Mirkbride, Cardon Company, Harvey Miles, C. D. Butler, R. L. Pearce, W. M. Eggleston, H. W. Pitcher, R. E. Butler, Harvey Pitcher, G. W. Leishman, W. P. Dopp, R. O. Hatch, Lorenzo Sorensen, M. C. Naegle, Mary E. Hansen, J. W. Rawlins, E. J. Cole, Park Romney, Melvin H. Buttars, Frank A. Bybee, G. H. Pearce, Louise Pearce, A. W. Hyde, H. K. Hoff, Alfred Jensen, Andrew H. Griffiths and J. H. Griffiths.

for the Organization of Cache County Drainage District #1.

PROCLAMATION ORDER

RE. Cache County Drainage District No. 1.

The petition having been heard in the manner required by law and the Board of County Commissioners having duly examined said petition, and having heard evidence concerning the same, and considered all objections to the same, it is ordered by the Board of County Commissioners, that the petition be, and the same is, hereby granted; and the Board of County Commissioners further finds that the work proposed in said petition to be done will be useful for agricultural or sanitary purposes to the owners of land within the proposed district; and the Board of County Commissioners also finds that the persons who have signed said petition are of lawful age and are a majority of the adult landowners, representing a major portion (more than one-half) of the lands to be affected by such work. And the Board of County Commissioners further finds that the said Drainage District to be known as, and hereby named Cache County Drainage District No. 1, the lands to be included in which are situated in the County of Cache, State of Utah, and the boundaries of which

said district are hereby fixed as follows:

Beginning at the northeast corner of Section 10, Township 14 North Range 1 West of the Salt Lake Base and Meridian, thence South one mile, thence South 45° West 3734 feet to the center of Section 15; thence south one mile to the center of Section 22; thence South 45° East 3734 feet to the southeast corner of Section 22; thence South one-half mile to the east quarter corner of Section 27, Thence West one and one-fourth miles; thence North 45° West 3734 feet to the Southwest corner of the southeast quarter of Section 21; thence north three and one-half miles to the southwest corner of the Southeast quarter of the northwest quarter of Section 4; thence North 18° 25' East 4177 feet; thence East one-half; thence South three-quarters mile to the north quarter corner of Section 10; thence east one-half mile to the point of beginning, inclosing an area of approximately 3900 acres; and a more particular description of the lands proposed to be included within the boundaries of the proposed drainage district as follows:

The Southwest quarter and the south half of the northwest quarter of Section 3, Township 14 North Range 1 West of the Salt Lake Base and Meridian; the Southeast quarter, the east half of the southwest quarter, the southeast 7 acres of the northwest quarter and the southeast 53 acres of the northeast quarter of Section 4; the east half and the east half of the west half of Section 9; all of Section 10; the west half and the northwest half of the northeast quarter of Section 15; the east half and the east half of the west half of Section 16; the east half and the east half of the west half of the southwest quarter of Section 21; the west half and the southwest half of the southeast quarter of Section 22; the north half of section 27; the northeast 140 acres of the northwest quarter and the northeast 20 acres of the northwest quarter of Section 28.

is duly established as provided by law.

and the following named persons are to be known as the Board of Supervisors for the terms set opposite their names:

R. E. Butler of Cornish, Utah, for the terms of three years.
Melvin H. Buttars, of Cornish, Utah, for the term of two years.

Sorenza Sorenson of Cornish, Utah, for the term of 1 year.

, outly for the term of 1 year.

H. a. Theuren

Board of County Commissioners

Attest:

County Clerk for Cache County.

The above Resolution was adopted this 23rd day of May A. D. 1921.

Filed Hay 23 rd 1921, WH, Chingg, clerk

Recorded Book J page 283.

Received of W. H. Chugg, Clerk in and for the County of Cache, State of Utah, the following election supplies for special bond election to be held at Cornish, Cache County, State of Utah, by the land owners within the Cache County Drainage District Number One on June 9, 1922;

Oaths for three election judges
Official Ballots
Official Tally Sheets
Certified copy of Equalized Assessment Roll for
lands within the said district.

Election Judge

CACHE COUNTY DRAINAGE DISTRICT NUMBER ONE.

Election June 9, 1922.

Certified County Assessment Roll
Certificates of Registration if any
List of persons challenged
1 Poll Book
1 Tally Sheet
Official oaths taken by judges of elect

10n

Filed June 10 th 1922 MH. Chingy: clirk

EXHIBIT "B"

GERTIFIED COUNTY ASSESSMENT ROLL

of

PROPOSED CACHE COUNTY DRAINAGE DISTRICT NO. L

in

Cache County, State of Utah, for the year 1921.

| Name of Owner | Description of Parcel | Acreage | Assessed |
|------------------------------------|--|---------|-----------|
| | | 1010000 | Taluation |
| | All in Twp. 14 N., R. 1 W.S.L.M. | | |
| | SECTION 3 | | |
| Wm. O. Hansen | The West Half of the Southeast quarter of the Northeast quarter, and also all that part of the southwest quarter of the northwest quarter lying east of the O.S.L. Rt. of Way, containing | | 9780 |
| Henry H. Allen, Covevelle, Utah | Commencing at the southwest corner of the northwest quarter of said section and running thence east 20 rods to the west side of the 0. S. L. R. R. Rt. of way, thence northwesterly along said Rt of way 80 rods; thence west 17½ roto the northwest corner of the southwest quarter of said section; thence south 80 rods to the place of beginning, containing | ds | 792 |
| | or beginning, containing | | 136 |
| O. S. L. Rt. of Way | A strip of land 150 feet wide running north and south across the southwest quarter of the northwest quarter of the said section, containing | 4 | |
| Lorenzo Sorensen | All of the West Half of the southwest quarter, lying west of the O. S. L. R. R. Rt. of | 00 | 4007 |
| / | way, containing | 22 | 4901 |
| Wm. P. Dopp | All that part of the West Half of the Southwest quarter lying East of the O. S. L. R. R. Rt. of Way, containing | 50 | |
| | containing | 50.90 | 18247 |
| Amalgamated Sugar Company | The East 46 rods of the South- east quarter of the southwest quarter of said section, con- taining | 23 136/ | 160 5280 |
| O. S.L.Rt of Way | A strip of land 150 feet wide running north and south agross the west half of the southwest quarter of said section | ė | |

Name of Owner

Description of Parcel

Acreage Assessed Valuation

Section 10

R. O. Hatch & M.C. Neagle

Commencing at a point 49 rods East of the North quarter corner of said section and running thence south 5 rods; thence south 37°07' East 23 rods 10 feet; thence south 59°07' East 12 rods; thence south 75° East 16 rods to the east line of the Northwest quarter of the northeast quarter of said section; thence north 34 rods more or less to the north line of said section; thence west 40 rods to the place of beginning, containing ...

170

5

R. O. Hatch

Beginning 80 rods south of the north quarter corner of the said section and running thence south 80 rods; thence East 47 rods; thence north 80 rods; thence west 47 rods to the place of beginning, also Beginning at a point 5 rods south the north quarter corner of said section and running thence east 40 rods; thence south 37° 07' East 10 rods; thence south 65 rods; thence west 47 rods; thence north 75 rods to the place of beginning, containing in all... 45.30 8311

M. C. Naegle

Beginning at a point 80 rods south and 47 rods east of the north quarter corner of said section; thence south 80 rods; thence east 33 rods; thence north 125 rods 132 feet to the south side of County Road; thence north 75° west 16 rods; thence north 59°07' West 12 rods; thence north
37° 07' West 11 rods 10 feet to a
point 65 rods north of the place of
beginning; thence south 65 rods to
the place of beginning, containing..25.10

Wm. Nielsen

Beginning at the west quarter corner of the northeast quarter of the northeast quarter of said section and running thence east 40 rods; thence south 80 rods; thence east 40 rods; thence south 10 rods; thence west 80 rods; thence north 90 rods to the place of beginning, containing.....

24.20 2880

| Name of Owner | Description of Parcel | Acreage | Assessed Valuation |
|--|--|----------------|---|
| / | Section 10 (ontinued) | | 100000000000000000000000000000000000000 |
| Edward Nielsen V M. Christofferaun | The South 30 rods of the southeast quarter of the northeast quarter of said section, containing | 15 | 3344 |
| Gilbert J.Baker | Commencing at the northwest corner of the southeast quarter of said section and running thence south 80 rods; thence east 60 rods; thence north 80 rods; thence west 60 rods to the place of beginning, also Beginning at the southwest corner of the southeast quarter of said section and running thence north 80 rods; east 60 rods; thence west 60 rods to the place of beginning, containing in all | 60 | 9520 |
| Oliver Nielsen Orson Nielsen Alvin Nielsen | Beginning at a point 80 rods west of the southeast corner of said section and running thence west 20 rods; thence north 160 rods; thence east 50 rods; thence south 120 rods; thence west 30 rods; thence south 40 rods to place of | | |
| Jesse G.Freckleton | Beginning at a point 80 rods north of the southeast corner of said section and running thence north 80 rods; thence west 50 rods; thence south 120 rods; thence east 10 rods; thence north 40 rods; thence east 40 rods to the place of beginning, containing | 42.50 27.50 | 85 4 0 2825 |
| Wm. B. Parkinson | The north half of the north half of the southwest quarter, less the right of way of the O.S.L.R.R.Co., containing | 38.50 | 9532 |
| A.D.Gudmanson Logan, Utah | The south half of the north half of the southwest quarter of said section, less the right of way of the O.S.L.R.K.Co., containing | 38.50 | 9532 |
| Melvin H. Buttars | west quarter of the said section, less the right of way of the O.S.L. R.R.Co., containing | 74.00 | 16484 |
| O.S.L.R.R.Co. | A strip 100 feet wide, 50 feet on each side of the center line of Rt. of way of 0.S.L.R.R.Co. through the S W. 1/4 of the said section, containing | 6.00 | |

| Name of Owner | Description of Parcel | Acreage | Assessed |
|----------------------------|---|---------|-----------|
| | Section 10 continued | | Valuation |
| Melvin H. Buttars | Commencing at the southwest corner of the northwest quarter of said section and running thence north 138 rods; thence east 7 chains to the 0. S. L. R. R. Rt. of way; thence south westerly along the right of way to the south line of quarter | | |
| Alfred Jensen | section; thence west 9 chains to the place of beginning, containing Beginning at the northeast corner of the northwest quarter of said section; thence south 160 rods; | 27 | 6017 |
| | thence west 226 rods to the O.S. L. Rt. of way; thence northerly along said right of way 142 rods; thence east 379½ feet; thence north 297 feet; thence east 102.64 feet to the place of beginning, containing | 116.94 | 26048 |
| Louis Troseth | Beginning at a point 2 rods east of a point 2 rods south of the northwest corner of said section; thence south 20 rods; thence east 16 rods; thence north 20 rods; thence west 16 rods to the place of beginning, containing | | 330 |
| Andersen & Sons | Commencing at a point 2 rods south of the north line of the said section being 29 rods east of a point 2 rods south of the northwest corner of said section; thence west 8 rods; thence south 20 rods; thence east 8 rods to the west line of the 0. S. L.; thence northwesterly 20 rods to place of beginning, contain- | | |
| A. J. Done Payson, Utah | Beginning at a point 102.64 rods west and 33 feet south of the northwast commer of the northwest quarter of said section; thence south 297 feet; thence west 379½ feet; thence northwest of the place of beginning; thence east 24 rods to the place | | 226 |
| James H. Smith | Beginning at a point 119.92 rods west and 33 feet south of the northeast corner of the northwest quarter of said section; thence south 297 feet; thence west 36 feet to east line of railroad; thence northwesterl along railroad to a point west of the place of beginning; thence east 54 feet to place of beginning, also, Beginning 15 rods south of a point 2 rods east of a point 2 rods south of the northwest corner of said section; thence south 5 rods; thence east 16 rods; thence north 5 rods; thence west 16 rods to the place of beginning, containing in all | ·y | 220 |

| Name of Owner | Description of Parcel | Acreage | Assessed Valuation |
|--------------------------------|---|------------|-----------------------|
| | Section 15 | | |
| Marian Dopp | Beginning at the northeast corner of said section; thence west 80 rods; thence south 40 rods; thence east 80 rods; thence north 40 rods to place of beginning, containing | 20 | 700 |
| Wm. D. Goodwin | The west 120 rods of the south- west quarter of said section, less the O. S. L. Rt. of Way, containing | 114 | 21104 |
| O.S.L.R.R.Co. | A strip of land 100 feet wide, being 50 feet on either side from the center of the O.S.L. R.R.Rt. of way, across the west half of the section section, running north and south, | 12 | |
| Sarah Pearce | Beginning at the northwest corner of the northwest quarter; thence east 47 rods; thence south 20 rods; thence west 47 rods; thence north 20 rods to the place of beginning, containing | 5.87 | 204 |
| Charles Hansen c/o E.J.Cole | Beginning 20 rods south of the northwest corner of said section; thence east 47 rods; thence south 80 rods; thence west 47 rods; to wagon road; thence north 80 rods to beginning, containing | 23.46 | 2695 |
| Walter M/Eggleston | Beginning 89 rods west of the north- east corner of the northwest quarter of said section; thence west 18 rods to 0.S.L.R.R.Rt. of way; thence south along R.R. 100 rods; thence east 8 rods to a point south of beginning; thence north 100 rods to beginning, containing | • | 1678 |
| John H.Pearce | Beginning 56 2/3 rods west of the northeast corner of the northwest quarter of said section; thence south 99 rods; thence west 32 1/3 rods; thence north 99 rods; thence east 32 1/3 rods to place of beginning, containing | 20.00 | 4499 |
| Frank A. Bybee | Beginning at the northeast corner of the northwest quarter of said section and running thence west 56 rods; thence south 100 rods; thence east 16 2/3 rods; thence north 20 rods; thence east 40 rods; thence north 80 rods to the place of beginning, containing | 30.20 | 5880 |
| David L. Kerr c/o W.R.Smith | Beginning at a point 40 rods west of the southeast corner of the northwest quarter of said section and running maxim thence west 119 rods; thence north 60 rods; thence east 119 rods; thence south 60 rods to the place of beginning, less the Rt. of way of the O.S.L. Containing | 42.65 | 6020 |
| | | OUSSEL LEX | |

| Name of Owner | Description of Parcel | Acreage | Assessed |
|-------------------------------------|---|---------|-----------|
| | Section 22 | | Valuation |
| | | | |
| Andrew M. Simmonds Weston, Idaho | Beginning at the northwest corner of said section and running thence south 80 rods; thence east 160 rods; thence north 40 rods; thence west 40 rods; thence west 120 rods to the place of beginning, less the 0.S.L.Rt. of Way, containing | 66.95 | 14927 |
| Andrew C.Simmonds | The south half of the northwest quarter of said section, except the U. S. L. Rt. of way, containing. | 76.95 | 17358 |
| 0.S.L.R.R. | A strip of land 100 feet wide, being 50 feet on either side of the center of said 0.S.L.Rt. of way across the west half of said section, running north and | | |
| | south, containing | 13.72 | |
| Huldah Petersen | Beginning at the northwest corner of the southwest quarter of said section and running thence south 80 rods; thence east 84 rods; to 0. S.L.Rt. of way; thence north westerly along the right of way to the north line of the Southwest quarter of said section; thence west 80 rods more or less to the place of | 37.79 | 8426 |
| Joseph Fife | Beginning at the northeast corner of the southwest quarter of said section and running thence west 76 rods to 0.S.L.Rt. of way, thence southeasterly along said right of way to the south line of the north half of the southwest quarter of said section; thence east 68 rods; thence north 80 rods; | | 8723 |
| Brigham Y.Bensen | The south half of the southwest quarter of said section less the O.S.L.Rt. of way, containing | 75.43 | 12144 |
| A.J.Hill | The West half of the Southwest quarter of the northeast quarter and the southwest quarter of the northwest quarter of the north- east quarter of said section, and also all the west half of the southeast quarter of said section lying west of the County road, | | |
| Albert Brough | The Southeast quarter of the southwest quarter of the | 70.00 | 4970 |
| | southeast quarter of said section, containing | 10 | 1000 |
| Joseph Wood | The south half of the southeast quarter of the southeast quarter of said section, containing | 20 | 1600 |
| | | | |

| Name of Owner | Description of Parcel Section 27 | Acreage | Assessed Valuation |
|---|---|----------|-----------------------|
| Joseph W. Wood | The north half of the north- east quarter of said section, containing | 80 | 10396 |
| Joseph W. Wood | The southwest quarter of the northeast quarter, containing | 40 | 4802 |
| Heirs of Sarah Lewis, Deceased, c/o Joseph Wood | The southeast quarter of the northeast quarter of said section, containing | 40 | 2525 |
| O.S.L.R.R. | A strip of land 100 feet wide being 50 feet on either side of the center of said 0.S.L.Rt. of way across the northwest quarter of said section, containing | 6.10 | |
| Brigham Bensen V | All of the Northwest quarter of said section, less the Right of way of the O.S.L., containing | 153.90 | 26950 |
| Clara S. Wheeler | Beginning 160 rods north and 2 rods west of the southeast corner of the southwest quarter of said section, thence west 1023 feet; thence south 98 feet; thence east 24 feet; thence south 118 3/4 feet; thence east 999 feet; thence north 216 3/4 feet to the place of beginning, containing | 5 | 1117 |
| Albert Brough V | Beginning 216 feet south and 33 feet west of the center of said section; thence north 89° 23' West 988 feet 2 inches; thence south 2°24'27" East 202.8 feet; thence south 89°23½' Eas 980 feet to a point south of the pl of beginning; thence north 218 feet to the place of beginning, containing | t ace | 116 |
| O.S.L.R.R.Co. | That part of the O.S.L.Rt of Way extending North and South through the north half of the northeast quarter of the southwest quarter of said section, containing | 4.50 | |
| James W. Hurren | That part of the following described tragt: Commencing at a point 434.8 south of a point 33 feet west of the center of said section; thence north 89°23½; West 980 ft; thence south 2°24'27" East 218.57 ft. thence east 8 ft; thence south 2°24'27" east 49.5 ft; thence south 30°18'29" East 112 ft.; thence south 88°12' East 823 ft. to a point south of the place of beginning; thence north 363.2 feet to beginning, in the north half of the northeast quarter of the southwest quarter of said section, containing. | ft; | |

| Name of Owner | Description of Parcel | Acreage | Assessed Valuation |
|---|---|---------|--------------------|
| | Section 28 | | |
| Mary Hansen | Beginning 40 rods east of the southwest corner of the north-west quarter of the northeast quarter of said section; thence north 78 rods to the county road; thence east along county road 14 rods; thence south 72. 75 rods; thence east 66 rods; thence south 5.14 rods; thence west 80 rods to the place of | | |
| | Also, the east half of the southeast quarter of the north-east quarter of said section, | 9 | 1067 |
| H. K. Hoff | Commencing 80 rods west and 2 | 19 | 1909 |
| | rods south of the northeast corner of said section; thence east 3 rods 13.37 feet; thence south 72.55 rods; thence west 21 rods 16.17 feet; thence north 72.75 rods; thence east 18 rods 2.8 feet to the place of beginning, | | |
| | containing | 26 | 1634 |
| Carroll & Leo Pullum | Beginning 2 rods south and 40 rods west of the northeast corner of said section; the ce south 72.75 rods; thence west 40 rods; thence morth 72.75 rods; thence east 40 rods to the place of beginning, less the | | |
| 1/ | County Road, containing | 17.80 | 3537 |
| Ammie M. Hill. | commencing at the northeast corner of the said section; thence south 80 rods; thence west 40 rods; thence north 80 rods; thence east 40 rods to the place of beginning, | | |
| | containing | 18.12 | 4043 |
| Lloyd L. Gullum | Beginning at a point 2 rods south and 1 rods west of the northeast corner of said section; thence south 10 rods; thence west 16 rods; thence north 10 rods; thence east 16 rods to the place of beginning, | | 940 |
| Freddie Pullum, | The west half of the southeast | 1 | 248 |
| Butte, Montana V c/o A.H.Griffiths, Clarkston, Utah | quarter of the northeast quarter of said section, containing | 19 | 4230 |

| Name of Owner | Description of Parcel Section 28 (continued) | Acreage | Assessed Valuation |
|--|--|---------|-----------------------|
| John H. Griffiths,V Clarkston, Utah | The east half of the south- west quarter of the north- east quarter of said section, containing | 18.80 | 4191 |
| Brigham Y. Bensen | That part of the east half of the northwest quarter of said section, lying east of the West Cache Canal, containing. | 20 | 1600 |
| | SECTION 21 | | |
| Samuel Tout | Beginning at the northeast corner of said section, thence west 160 rods; thence south 31 rods; thence east 160 rods; thence north 31 rods | | |
| | to the place of beginning, contain- | 31 | 3812 |
| David H.Creger Coo Amasa Hyde | Beginning at a point 59 rods south of the northeast corner of the northeast quarter of said section; thence north 28 rods; thence west 160 rods; thence south 28 rods; thence east 81½ rods; thence south 41 rods; thence east 78½ rods; thence north 41 rods to | | |
| Robert Austin | the place of beginning, constining Beginning at a point 59 rods south and 78½ rods west of the northeast | 49 | 8113 |
| | corner of the said section; thence west 80 rods; thence south 11 rods; thence east 3 rods; thence south 30 rods; thence east 77 rods; thence north 41 rods to the place of begin- | | |
| | ning, containing | 19.38 | 30 |
| | West Cache Canal, containing Also beginning at the center of the northwest quarter of said section and running thence south 40 rods; thence west to the West Cache Canal; thence northerly following said canal to a point west of the place of beg- inning; thence east to the place of | } | 2455 |
| | beginning; containing | 6.33) | |
| | Also the North half of the southeast quarter of said section, containing. | | 9920 |



Name of Owner

Description of Parcel Section 21 (continued)

Acreage Assessed valuation

Andrew N. Austin

49.25 5049

Wm. G. Austin

The north half of the south half of the south half of the northeast quarter of said section, also, The south half of the northeast quarter of the northwest quarter of said section, less right of qay of the O.S.L., containing....

39.25 4550

Adelbert Austin /

The south 20 rods of the northeast quarter of said section, also, the north half of the southeast quarter of the northwest quarter of said section, containing......

39.25 4400

Rufus E. Butler

73.30 15081

Nephi Rogers

Beginning at a point 2 rods north of the southeast corner of said section; thence north 6 rods; thence west 133.2 rods; thence south 6 rods; thence east 133.2 rods to the place of beginning, containing......

4.70 waste

| Name of Owner | Description of Parcel | Acreage | Assessed Valuation |
|--------------------------------------|--|---------|-----------------------|
| | Section 21 (continued) | | Valuation |
| Brigham Y. Bensen | All that part of the southeast quarter of the southwest quarter of said section lying east of the West Cache Canal, containing | 38 | 2736 |
| Thomas Marriott V | The northeast quarter of the southwest quarter and all that part of the northwest quarter of the southwest quarter lying east of the West Cache Canal, | | |
| 1, | containing | 53 | 3866 |
| Aaron J. Hill Smithfield, Utah | All that part of the south half of the south half of the north- west quarter of said section lying east of the the West Cache | | |
| | Canal, less right of way of the O.S.L., containing | 26 | 2366 |
| | | | |
| | SECTION 16 | | |
| Ray Lamar Pearce | The northeast quarter of the northeast quarter of said section, | 40 | 3663 |
| | containing | 40 | 2002 |
| Jas.W.Kirkbride Smithfield, Utah | The southeast quarter of the northeast quarter of said section, containing | 40 | 1386 |
| No record. | The northeast quarter of the southeast quarter of said section, | | |
| c/o Wm.D.Goodwin | containing | 40 | 880 |
| Ernest L. Butler L c/o C.D.Butler | Commencing 40 rods north of the southeast corner of the said section, and running thence west 200 rods; thence north 40 rods; thence east 200 rods; thence south 40 rods to | | |
| | the place of beginning, Also, Beginning at a point 80 rods north and 120 rods east of the south- west corner of said section; thence east 120 rods; thence north 260 feet; thence west 120 rods; thence south 260 feet to the place of beginning, | | |
| | containing in all | 61 | 3449 |
| Charles G.Wood | Beginning at the southeast corner of said section, thence north 40 rods; thence west 200 rods; thence south 40 rods; thence east 200 rods; to the place of beginning, contain- | | |
| | ing | 50 | 6089 |

Name of Owner Description of Parcel Acreage Assessed Valuation Section 16 (continued) Commencing at a point 40 rods west of the south-east corner of the southwest quarter and running thence Robert Austin north 40 rods; thence west 70 rods more or less to the West Cache Canal; thence south along canal to West line of Section line; thence east 60 rods more or less, containing... 16 297 Rufus E. Butler V Beginning at a point 40 rods North and 40 rods west of the south quarter corner of said section; thence north 13.939 chains; thence west to the West Cache Canal; thence southerly to a point West of the place of beginning, thence east 18 chains to the place 40 2045 of beginning, containing John W. Pitcher Beginning at a point 80 rods west and 32 rods south of the north quarter corner of said section and running thence west 180 rods, more or less to the West Cache Canal; thence south along the West Cache Canl 32 rods to a point 96 rods north of the south line of said section; thence east 180 rods more or less; thence north 31.2 rods to the place of beginning containing Also beginning at a point 80 rods west of the east quarter corner of said section; thence north 120 rods; thence west 206 rods more or less 25319 to the West Cache Canal; thence southwesterly following the meanderings of the said canal to a point west of the place of beginning, thence east 200 rods more or less to the place of beginning, containing 169 Thomas Marriott Commencing at a point 47.75 rods north of the southeast corner of the northwest quarter of the southeast quarter of said section; thence north 32 1/4 rods; thence west 200 rods more or less to the West Cache Canal; thence south along the said canal to a point due west of the place of beginning; thence east 180 rods more or less to the place of beginning, containing..... 3480

| Name of Owner | Description of Parcel | Acreage | Assessed Valuation |
|------------------|---|---------|-----------------------|
| | Section 9 | | |
| Chris P. Malonis | Beginning on the east line of the West Cache Canal Company's Right of Way, at a point so uth 88° East 16.35 chains from a point 5.12 chains north of the southwest corner of said section; thence south 88° East parallel to the south line of said section 44.31 chains; thence south 14.87 chains; thence north 88° West parallel to the north line of section 16 50.45 chains to a point on the east line of said right of way; thence north 42° O7' East along the East line of said right of way 2.5 chains; thence north 18° 30' East along said right of way 13.60 chains to the place of beginning, | | |
| | and situated in the south half of section 9 and the north half of section 16 said township and range. | 70 | 6472 |
| Ephraim Bergeson | Beginning at a point 0.50 chains south of the northeast corner of the Said section; thence south 9.5 chains; thence west 5 chains; thence south 10 chains; thence west 35 chains; thence north 19.5 chains; thence east 40 chains to the place of beginning, | | |
| | containing | 71 | 15575 |
| Edward Chayson | The north half of the south half of the northeast quarter of said | 10 | 7009 |
| | CARTIAN CANTELINING | ALI I | 711112 |

section, containing

Wm. B. Parkinson

R.O/Hatch

The south half of the south half of the northeast quarter of said section, containing......

The north half of the north half of the southeast quarter of said section, containing......

40

40

40

7002

7002

6287

| Name of Owner | Description of Parcel | Acreage | Assessed Valuation |
|---|--|---------|-----------------------|
| | Section 9 (continued) | | ¥ 0.2 0.0 0 2 0 12 |
| Park Romney | The south half of the north half of the southeast quarter of said section, containing. | 40 | 6287 |
| | Also, beginning at a point south 88° east 15.27 chains; of a point 20 chains north of the southwest corner of said section; thence south 88° East 45.35 chains; thence South 14.88 chains; thence north 88° West 44.31 chains; thence north 18°30' East along the West Cache Canal 4 chains; thence north 12° 05' West 11.40 chains to the | | |
| Mary Chatwin | The Southeast quarter of the | 65.58 | 6259 |
| c/o John Lambros | southeast quarter of said section, containing | 40 | 8542 |
| Geo.D.Cardon Logan, Utah c/o Eldon Leavitt | Beginning at the center of said section; thence south 80 rods; thence morth 80 rods; thence east 40 rods to the place of beginning, | | |
| | containing | 20 | 2970 |
| Cardon Company, V | Commencing 40 rods west of the northeast corner of the south-west quarter of said section; thence south 80 rods; thence west to West Cache Canal; thence north along said canal to the north line of quarter section; thence east to the place of | | |
| | beginning, containing | 34 | 5049 |
| Louis Troseth | The Southeast quarter of the northwest quarter and that part of the northwest quarter of the northwest quarter and the southwest quarter of the northwest quarter lying east of the West | | |
| / | Cache Canal, containing | 102 | 615 |
| George Troseth | The Northeast quarter of the northwest quarter of said section, except the County Road, containing | 39 | waste |
| Cornish Corporation of the Church of J.C. of L.D.S. | Beginning at a point 40 rods south of the northeast corner of said section; thence south 24 rods; thence west 20 rods; thence north | | |
| | 24 rods; thence east 20 rods to the place of beginning, containing | 1 | |
| | | | |

| Name of Owner | Description of Parcel | Acreage | Assessed Valuation |
|--------------------------------------|---|---------|-----------------------|
| | Section 4 | | |
| | | | |
| Joseph W. Rawlins | The north 30 rods and the south half of the southeast quarter of said section, containing | 108 | 16863 |
| Ernest K.Freckleton Weston, Idaho | Beginning 30 rods south of the northeast corner of the southeast quarter of said section; thence south 30 rods; thence west 160 rods; thence north 30 rods; thence east 160 rods to the place of beginning, containing 30 acres | 30 | 1040 |
| F.L.Bair c/o Peter M. Viebell | Beginning at a point 80 rods north of the southeast corner of the southeast quarter of said section; thence west 160 rods; thence north 20 rods; thence east 160 rods; thence south 20 rods to the place of | | |
| / | beginning, containing | 20 | 2970 |
| B.F.Bingham | Beginning at the center of said section and running thence south 6.66 chains; thence west 17 chains more or less to the West Cache Canal; thence northeasterly along the line of said canal 10 chains more or less to a point west of the place of beginning; thence east 8.5 chains to the place of beginning, | | |
| / | containing | 8.75 | |
| Lewis Bingham | Beginning 92 rods East of the Southwest corner of the northeast quarter of said section; thence east 17.00 chains; thence north 10.80 chains; thence west 17 chains; thence south 10.80 chains to the place of beginning, con- | | |
| | taining | 19.10 | 275 |
| | tainingbeing 14.75 acres in the south- west quarter of the northeast quar- ter and 5 acres in the southeast quarter of the northwest quarter of said section. | 19.75 | 2150 |
| James Bingham | Beginning at a point 10.80 chains north of the east quarter corner of said section; thence west 17 chains; thence north 4.40 chains more or less to the West Cache Canal; thence northeasterly following said canal to a point north of the place of beginning; thence | | |

| Name of Owner | Description of Parcel Section 4 (continued) | ge | Assessed Valuation |
|--|---|----|-----------------------|
| James Bingham (continued) | south to the place of beginning, 7.40 chaims, containing | 10 | 400 |
| Ray E. Bingham | Beginning 52 rods east of southwest corner of the northeast quarter and running thence east 40 rods; thence north 60 rods more or less to the east line of the west Cache Canal; thence southwesterly along said canal to a point due north of the place of beginning; thence south 10 chains more or less to the place of beginning, containing | 13 | 517 |
| Wm. Bingham | Beginning at a point 30 rods north of the south quarter corner of said section and running thence north 25 chains; thence west 17 chains more or less to the West Cache Canal; thence southwesterly following the meanderings of said canal to a point due west of the place of beginning; thence east 30 chains more or less to the place of beginning, containing | 60 | 4380 |
| George Troseth V | All that part of the south 30 rods of the southwest quarter of the said section lying east of the West Cache Canal, containing | 21 | 940 |
| Cornish Corporation of the Church of J. C. of L. D. S. | Commencing 20 rods west of the southeast corner of said section; thence north 12 rods; thence west 13 1/3 rods; thence south 12 rods; thence east 13 1/3 rods to the place of beginning, containing | 1 | |

CERTIFICATE

STATE OF UTAH
SS
COUNTY OF CACHE

I, R. W. James, Assessor in and for the County of Cache, State of Utah, hereby certifies that the foregoing is a true and correct list of names of owners, descriptions of lands, acreage and assessed valuation of the owners of land within the boundaries of the Cache County Drainage District Number One, as appears from the official equalized county assessment roll for the year 1921, as shown by the records of my office, and that the same is a correct copy of such assessment roll.

County Assessor of Cache County, Utah.

STATE OF UTAH
COUNTY OF CACHE

duly sworn deposes and says: that he is a citizen of the United States over the age of 21 years and a resident of Connich, Cache County, Utah, and that he is now and has been for years last past the owner of and the holder of tible or evidence of title to the following described real estate, situated in the County of Cache and State of Utah, and within the boundaries of the Cache County Drainage District Sumber One:

3 SELPSELY SELY SILE 9 TI41X

and that as such land owner he is entitled to vote at the special election held in the said district on June 9, 1922, to determine the question of whether or not bonds of the said district in the sum of \$125,000.00 should be issued and sold.

Subscribed and Sworn to before me this 9th day of June, 1922.

To Hatch . Slection Judge.

Holice Somboos

STATE OF UTAH

SS
COUNTY OF CACHE

duly sworn deposes and says: that he is a citizen of the United States over the age of 21 years and a resident of Consish.

Cache County, Utah, and that he is now and has been for 5

years last past the owner of and the holder of title or evidence of title to the following described real estate, situated in the County of Cache and State of Utah, and within the boundaries of the Cache County Drainage District Number One:

Comunicing 40 rd N of the SE Counts of Hase. 16

menning Thence west 200 rds. theree north 40 rd thence & 200 rds thence S 40 rds to place of moto beginning, Also begginning at a foint 80 rd N 120 ft of SM Counts of said see 16 Thence S 70 rds T

and that as such land owner he is entitled to vote at the special election held in the said district on June 9, 1922, to determine the question of whether or not bonds of the said district in the sum of \$125,000.00 should be issued and sold.

Subscribed and Sworn to before me this 9th day of June, 1922.

election Judge.

la Di Buller

STATE OF UTAH COUNTY OF CACHE

Filer M Veibell, being first duly sworn deposes and says: that he is a citizen of the United States over the age of 21 years and a resident of Comish, years last past the owner of and the holder of title or evidence of title of the following described real estate, situated in the County of Cache and State of Utah and within the boundaries of the Cache County Drainage District Number One: 80 Rds North of S.E. Corner of SE 14 of See 4

(1 14R1W

and that as such land owner he is entitled to vote at the special election held in the said district on June 9, 1922, to determine the question of whether or not bonds of the said district in the sum of \$125,000.00 should be issued and sold.

Peter an Veibell

Subscribed and sworn to before me this 9th day of June, 1922.

Haleh Haleh

STATE OF UTAH
SS
COUNTY OF CACHE

duly sworn deposes and says: that he is a citizen of the United States over the age of 21 years and a resident of Connach, Cache County, Utah and that he is now and has been for Z years last past the owner of and the holder of title or evidence of title of the following described real estate, situated in the County of Cache and State of Utah and within the boundaries of the Cache County Drainage District Number One:

1 west

and that as such land owner he is entitled to vote at the special election held in the said district on June 9, 1922, to determine the question of whether or not bonds of the said district in the sum of \$125,000.00 should be issued and sold.

Subscribed and sworn to before me this 9th day of June, 1922.

Election Judge

let of her

STATE OF UTAH
SE
COUNTY OF CACHE

duly sworn deposes and says: that he is a citizen of the United states over the age of 21 years and a resident of Sogur.

Cache County, Utah and that he is now and has been for years last past the owner of and the holder of title or evidence of title of the following described real estate, situated in the County of Cache and State of Utah and within the boundaries of the Cache County Drainage District Number One:

Beginning at NE CornerSes, - 114 TT 121 Containing 31 acres

and that as such land owner he is entitled to vote at the special election held in the said district on June 9, 1922, to determine the question of whether or not bonds of the said district in the sum of \$125,000.00 should be issued and sold.

Subscribed and sworn to before me this 9th day of June, 1922.

No Hateh

If aymond

| STATE | OF | UTAH | |
|---------|----|--------|----|
| | | | SS |
| COTTNEY | OF | GACHE. | |

Commencing at a point 20 rode Morth of the South Gost Corner of fee 21, Township 14M. Atest Rouge 1 Mest take merelian to running thence Mest 15.8 rode thence Morth 20 rods thence 6. 158 rode thence Morth 20 rods thence 6. 158 rode thence

and that as such land owner he is entitled to vote at the special election held in the said district on June 9, 1922, to determine the question of whether or not bonds of the said district in the sum of \$125,000.00 should be issued and sold.

Subscribed and Sworn to before me this 9th day of June, 1922.

Election Judge.

STATE OF UTAH
COUNTY OF CACHE

duly sworn deposes and says: that he is a citizen of the United

States over the age of 21 years and a resident of Mandow.

Cache County, Utah, and that he is now and has been for 10

years last past the owner of and the holder of tible or evidence
of title to the following described real estate, situated in
the County of Cache and State of Utah, and within the boundaries
of the Cache County Brainage District Humber One:

Biginning at the N. K. Corner of the CNE 14 of Sie 27

IN 14 Nof R 1 thist of S.J. Meridian running
thunce S B ids Thence & 100.7 ids Thence CNE3 ide

there West one hundred first sorn thills to the place
of beginning; Containing 35 acres according to M.S. Survey

election held in the said district on June 9, 1922, to determine the question of whether or not bonds of the said district in the sum of \$125,000.00 should be issued and sold.

Subscribed and Sworn to before me this 9th day of June, 1922.

Election Judge.

| STATE OF UTAH SS |
|--|
| COUNTY OF CACHE |
| Doff, being first |
| duly sworn deposes and says: that he is a citizen of the United |
| States over the age of 21 years and a resident of Lewiston. |
| Cache County, Utah, and that he is now and has been for |
| years last past the owner of and the holder of title or evidence of |
| title to the following described real estate, situated in the County |
| of Cache and State of Utah, and within the boundaries of the Cache |
| County Drainage District Number One: - Beginning at a point 8000 |
| County Drainage District Number One: Beginning at a point 80 ms. |
| 1 . Al . S Ino nas; |
| There & 10 rds There worth 40 do There east |
| Hords to the place of beginning |

and that as such land owner he is entitled to vote at the special election held in the said district on June 9, 1922, to determine the question of whether or not bonds of the said district in the sum of \$125,000.00 should be issued and sold.

Subscribed and sworn to before me this 9th day of June, 1922.

Election Judge.

JEDopp

STATE OF UTAH

SS

COUNTY OF CACHE

duly sworn deposes and says: that he is a citizen of the United

States over the age of 21 years and a resident of Logan

Cache County, Utah, and that he is now and has been for bomonths

years last past the owner of and the holder of title or evidence of

title to the following described real estate, situated in the County

of Cache and State of Utah, and within the boundaries of the Cache

County Drainage District Number One:- Conserving 18 or North of

the S. W. Corner of Shirt 14 Trange 1W Abbunce

of #20 rdo W there 1606 there 20 rdo routh there

and that as such land owner he is entitled to vote at the special election held in the said district on June 9, 1922, to determine the question of whether or not bonds of the said district in the sum of \$125,000.00 should be issued and sold.

Subscribed and sworn to before me this 9th day of June. 1922.

Election Judge.

STATE OF GTAR

38

COUNTY OF CACES

Tober Wan Dake, being first daly sworn deposes and sayes that he is a citizen of the United States over the age of 21 years and a recident of Jacobs.

Cache County, Utah, and that he is now and has been for 6 months years last past the owner of and the holder of title or evidence of title to the following described real estate, situated in the County of Cache and State of Utah, and within the boundaries of the Cache County Drainage District Number Ones

Six 27 Ti4 TiW of 3 I Medican

and that as such land owner he is entitled to vote at the special election held in the said district on June 9, 1922, to determine the question of whether or not bonds of the said district in the sum of \$125,000.00 should be issued and sold.

Subscribed and evern to before me this 9th day of June, 1922.

Election Juigo.

STATE OF UTAH

SS

COUNTY OF CACHE

| alice allied, being first |
|---|
| duly sworn deposes and says: that he is a citizen of the United |
| States over the age of 21 years and a resident of Wenton, |
| Cache County, Utah, and that he is now and has been for |
| years last past the owner of and the holder of title or evidence |
| of title to the following described real estate, situated in the |
| County of Cache and State of Utah, and within the boundaries of |
| the Cache County Drainage District Number One: Beginning at a point 10 Rds W of the N.E. Corner of Sie 27 running themse 21 44.3 rds 44.3 rds There & 160 rds there & 44.3 rds |
| Thence N160 rds to place of beginning |
| Containing 44.3 heres |
| |

and that as such land owner he is entitled to vote at the special election held in the said district on June 9, 1922, to determine the question of whether or not bonds of the said district in the sum of \$125,000.00 should be issued and sold.

Subscribed and sworn to before me this 9th day of June, 1922.

Election Judge.

STATE OF UTAH

SS

COUNTY OF CACHE

and that as such land owner he is entitled to vote at the special election held in the said district on June 9, 1922, to determine the question of whether or not bonds of the said district in the sum of \$125,000.00 should be issued and sold.

John Educard James

Subscribed and sworn to before me this 9th day of June, 1922.

Election Judge.

10 Hatch

HATU TO ETATE

55

COUNTY OF CACES

| Thomas Gilbert Brigham wing street |
|--|
| duly sorra deposes and says: that he is a citizen of the United States |
| over the age of 21 years and a resident of Consish |
| Cache County, Utch, and that he is now and has been for |
| years last past the owner of and the holder of title or evidence of |
| title to the following described real estate, situated in the County |
| of Cache and State of Utah, am within the boundaries of the Cache |
| See 4 914 Range 1 West of & Smedrian |

and that as such land owner he is entitled to vote at the special election held in the said district on June 9, 1922, to determine the question of whether or not bonds of the said district in the sum of \$125,000.00 should be issued and sold.

Subscribed and sworn to before we this 9th day of June, 1922.

Election Judge.

Ther Gilby Bingham

STATE OF UTAH

33

COUNTY OF CACHE

| John Monasmith, being first |
|--|
| duly sworn doposes and says: that he is a citizen of the United States |
| over the age of 21 years and a resident of Chunton |
| Cache County, Utah, and that he is now and has been for |
| years last past the owner of and the holder of title or evidence of |
| title to the following described real estate, situated in the County |
| of Cache and State of Utah, ami within the boundaries of the Cache |
| Some of the SHalf of SN14 of see 22 TI4 RIN |

and that as such land owner he is entitled to vote at the special election held in the said district on June 9, 1922, to determine the question of whether or not bonds of the said district in the sum of \$125,000.00 should be issued and sold.

Subscribed and sworn to before me this 9th day of June, 1922.

Clection Judge.

I Monoometh

STATE OF UTAH

SS

COUNTY OF CACHE

Mustofferso, being first duly sworn deposes and says: that he is a citizen of the United States over the age of 21 years and a resident or Counish.

Cache County, Utah, and that he is now and has been for 3

years last past the owner of and the holder of title or evidence of title to the following described real estate, situated in the County of Cache and State of Utah, and within the boundaries of the Cache County Drainage District Number One: South 30 rds of the SE/4 of The NE/4 of See 10

and that as such land owner he is entitled to vote at the special election held in the said district on June 9, 1922, to determine the question of whether or not bonds of the said district in the sum of \$125,000.00 should be issued and sold.

m. Christofferson

Subscribed and sworn to before me this 9th day of June, 1922.

Election Judge.

TO Hatch

| STATE (| OF | UTAH | |
|-----------|-----|------------|---|
| | | | S |
| CHATTAINY | CVS | OLA CHEZEN | |

| Tafnyth Bugham, being first |
|--|
| duly sworn deposes and says: that he is a citizen of the United States |
| over the age of 21 years and a resident of Countsh |
| Cache County, Utah, and that he is now and has been for |
| years last past the owner of and the holder of title or evidence of |
| title to the following described real estate, situated in the County |
| of Cache and State of Utah, am within the boundaries of the Cache |
| County Drainage District Number One: Wof ST Munichian |

and that as such land owner he is entitled to vote at the special election held in the said district on June 9, 1922, to determine the question of whether or not bonds of the said district in the sum of \$125,000.00 should be issued and sold.

Lafage He Bingham

Subscribed and sworn to before me this 9th day of June, 1922.

Election Judge.

| STATE | OF | UTAH |
|-------|----|------|
|-------|----|------|

SS

COUNTY OF CACHE

| Wallace Dinaham, being first |
|--|
| duly sworn deposes and says: that he is a citizen of the United States |
| over the age of 21 years and a resident of |
| Cache County, Utah, and that he is now and has been for |
| years last past the owner of and the holder of title or evidence of |
| title to the following described real estate, situated in the County |
| of Cache and State of Utah, and within the boundaries of the Cache |
| County Drainage District Number One: Section 40114 Range 17 of Af Meridian |

and that as such land owner he is entitled to vote at the special election held in the said district on June 9, 1922, to determine the question of whether or not bonds of the said district in the sum of \$125,000.00 should be issued and sold.

Subscribed and sworn to before me this 9th day of June, 1922.

Election Judge.

STATE OF UTAH

SS

COUNTY OF CACHE

Autumn Singham, being first duly sworn deposes and says: that he is a citizen of the United States over the age of 21 years and a resident of Somush, Cache County, Utah, and that he is now and has been for title or evidence of title to the following described real estate, situated in the County of Cache and State of Utah, and within the boundaries of the Cache County Drainage District Number One:

and that as such land owner he is entitled to vote at the special election held in the said district on June 9, 1922, to determine the question of whether or not bonds of the said district in the sum of \$125,000.00 should be issued and sold.

Subscribed and sworn to before me this 9th day of June, 1922.

Election Judge.

Auturn Binalam

STATE OF STATE

COUNTY OF GACHES

and that as such land owner he is entitled to vote at the special election held in the said district on June 9, 1922, to determine the question of whether or not bonds of the said district in the sum of \$125,000.00 should be issued and sold.

Subscribed and sworn to before me this 9th day of June, 1922.

Election Judgo.

To Stateh

STATE OF UTAH

33

COUNTY OF CACHE

and that as such land owner he is entitled to vote at the special election held in the said district on June 9, 1922, to determine the question of whether or not bonds of the said district in the sum of \$125,000.00 should be issued and sold.

Subscribed and sworn to before me this 9th day of June, 1922.

Haleh

Election Judge.

mystle B. Shuter

COUNTY OF CACHE

| MA Hoskelley, being first |
|--|
| duly sworn deposes and says: that he is a citizen of the United |
| States over the age of 21 years and a resident of Ofunton. |
| Cache County, Utah, and that he is now and has been for |
| years last past the owner of and the holder of title or evidence |
| of title to the following described real estate, situated in the |
| County of Cache and State of Utah, and within the boundaries of |
| the Cache County Drainage District Number One: NW12 of NW14 of See 22 11 14 Range 171 |
| J.S. Meridian |

and that as such land owner he is entitled to vote at the special election held in the said district on June 9, 1922, to determine the question of whether or not bonds of the said district in the sum of \$125,000.00 should be issued and sold.

**Dullian Hollichter*

**Dullian Hollichter*

**Dullian Hollichter*

**Dullian Hollichter*

**The state of the said district in the sum of \$125,000.00 should be issued and sold.

Subscribed and sworn to before me this 9th day of June, 1922,

Election Judge.

AFFIDAVIT

STATE OF UTAH
SS
COUNTY OF CACHE

duly sworn deposes and says; that he is a citizen of the United States over the age of 21 years and a resident of Munitor.

Cache County, Utah and that he is now and has been for Snuorth years last past the owner of and the holder of title or evidence of title of the following described real estate, situated in the County of Cache and State of Utah and within the boundaries of the Cache County Drainage District Number One:

Communeing of the A.E.Comer of the SEST. Mendiam Containing 24 acres more or less

and that as such land owner he is entitled to vote at the special election held in the said district on June 9, 1922, to determine the question of whether or not bonds of the said district in the sum of \$125,000.00 should be issued and sold.

Lucy & Austin

Subscribed and sworn to before me this 9th day of June, 1922.

Hatch Judge

All affedavits Challenged Total 22
FO Statch
Edward Chayson
HKKHOff

OFFICIAL POLL SHEET

In the matter of the Cache County Drainage District Number One.

Election to determine whether or not bonds of the said district in the sum of \$125,000.00 should be issued and sold.

(Judges will writ name of voter in blank space and after his name in the column designated for that purpose the word voted.)

Authorn Brigham Voted

Vallace Bingham

Voted

Voted

Thomas Maniett

Woled

Whomas Maniett

Me Christofferon

Voted

Class Whicher

Claim Vielsen

Voted

Butter Doff Voted Voted Thobest Constin Voted andersono Lons Voted Oliver Nuclson Voted Wom Glinstin Voted adelbert austin Voted Kilbert & Baker Kobert W Van Dyke Voted Voted STATE OF UTAH

SS
COUNTY OF CACHE

We the undersigned judges of Cache County Drainage District Number One for special bond election held at Cornish, Cache County, Utah, within said district on June 9, 1922, hereby certify that the within and foregoing is the official poll list of the names of each person voting at a special election held at Cornish, Utah, within said district on June 9, 1922, for the purpose of voting on the question, "Shall negotiable coupon bonds of the Cache County Drainge District Number One, in the sum of \$125,000.00 with interest thereon not to exceed six per cent per annum, payable semi-annually, payable in not less than five years nor more than forty years after date in the manner and form prescribed by section 2071 of the Compiled Laws of Utah, 1917, be issued and sold for the purpose of constructing drains, drainage canals and other required improvements necessary to drain the lands within the said district".

we further certify that at such election the total number of votes cast in favor of the said bond issue was 39

votes and that the total number of votes case against the said bond issue was 41 and we hereby declare the election carried in favor of "Bonds 0 ".

write in "yes" or "no".

That at such election no persons were permitted to vote except owners of title or evidence of title to land within said district.

Dated this 9th day of June, 1922.

Judges of election

50 Stateh Edward Clayso

OFFICIAL POLL SHEET

In the matter of the Cache County
Drainage District Number One.

Election to determine whether or not bonds of the said district in the sum of \$125,000.00 should be issued and sold.

(Judges will writ name of voter in blank space and after his name in the column designated for that purpose the word voted.)

E Shuam Biggison Hay Tamar Traver VII Kaymond V CD Butter Jussie Thick John Tambors Mary Hansen Comie el Hill Floyd & Pullum holl Pullum Joseph W Wood Cardon Co By Ges & Cardon Gro & Cardon a. A. Griffeth andrew Mustin Joseph Chife Briggs / Charles & Woods John Edward Tower alie & allred William A. Fookelly Mystle B Strenter 1 Brank Hunter Jahres Afmitt Sarah Pearce Jak Konney B. H. Benson A Siffeths Valbert Brough

Voted Voted Voted Voted Voted. Voted Voted Voted Voted Voted Voted Voted Voted Voled Voted Voted Voted Voted Voted Voted Voted 1 Voted Voted Voted Voted Voted Voted Voted Voted Voted

STATE OF UTAH
SS
COUNTY OF CACHE

We the undersigned judges of Cache County Drainage District Number One for special bond election held at Cornish, Cache County, Utah, within said district on June 9, 1922, hereby certify that the within and foregoing is the official poll list of the names of each person voting at a special election held at Cornish, Utah, within said district on June 9, 1922, for the purpose of voting on the question, "Shall negotiable coupon bonds of the Cache County Drainge District Number One, in the sum of \$125,000.00 with interest thereon not to exceed six per cent per annum, payable semi-annually, payable in not less than five years nor more than forty years after date in the manner and form prescribed by section 2071 of the Compiled Laws of Utah, 1917, be issued and sold for the purpose of constructing drains, drainage canals and other required improvements necessary to drain the lands within the said district".

We further certify that at such election the total number of votes cast in favor of the said bond issue was 39

votes and that the total number of votes case against the said bond issue was 41 and we hereby declare the election carried in favor of "Bonds or "no".

That at such election no persons were permitted to vote except owners of title or evidence of title to land within said district.

Dated this 9th day of June, 1922.

Judges of election.

OFFICIAL TALLY SHEET

In the matter of the Cache
County Drainage District Number One.

Election to determine whether or not bonds of the said district in the sum of \$125,000.00 should be issued and sold.

State of Utah ss County of Cache

We the undersigned judges of Cache County Drainage District
Number One for special bond election hedl at Cornish, Cache County,
Utah, within said district on June 9, 1922, hereby certify that the
within and foregoing is the official (tally sheet and list of votes cast
by the land owners of Cache County Drainage District Number One) at a
special election held at Cornish, Utah, with said district on June 9,
1922 for the purpose of voting on the question, "Shall negotiable
coupon bonds of the Cache County Drainage District Number One, in the
sum of \$125,000.00 with interest thereon not to exceed six per cent per
annum, payable semi-annually, payable in not less than five years nor
more than forty years after date in the manner and form prescribed
by section 2071 of the Compiled Laws of Utah, 1917 be issued and sold
for the purpose of constructing drains, drainage canals and other
required improvements necessary to drain the lands within the said
district."

That at such election no persons were premitted to vote except owners of title or evidence of title to land within said district.

Dated this 9th day of June, 1922.

Judges of election.

OATH OF JUDGES OF ELECTION

STATE OF UTAH
SS
COUNTY OF CACHE

that I will support, obey and defend the Constitution of the United States, and the Constitution of this State, and that I will discharge the duties of my office as Judge of election at the election of the land owners within the Cache County Drainage District Number One to be held June 9, 1922, at Cornish, Cache County, Utah, to which I have been appointed with fidelity, so help me God.

State

Subscribed and sworn to before me this gray of fune,

My commission expires May 4, 1925.

Notary Public

Residing at: Cornish

Whah

OATH OF JUDGES OF ELECTION

STATE OF UTAH

COUNTY OF CACHE

I, O. Jack, do solemnly swear that I will support, obey and defend the Constitution of the United States, and the Constitution of this State, and that I will discharge the duties of my office as Judge of election at the election of the land owners within the Cache County Drainage District Number One to be held June 9, 1922, at Cornish, Cache County, Utah, to which I have been appointed with fidelity, so help me God.

K O Statch

Subscribed and sworn to before me this Pth day offune, 1922.

go.

Notary Public

Residing at: Cornel

Dandudge

My commission expires May 4, 1925.

OATH OF JUDGES OF ELECTION.

STATE OF UTAH COUNTY OF CACHE

Edward Careson, do solemnly swear that I will support, obey and defend the Constitution of the United States, and the Constitution of this State, and that I will discharge the duties of my office as Judge of election at the election of the land owners within the Cache County Drainage District Number One to be held June 9, 1922, at Cornish, Cache County, Utah, to which I have been appointed with fidelity, so help me God.

Edward Clayson, Subscribed and sworn to before me this Ith day of June

1922.

Residing at:

My commission expires May 4, 1925.

CACHE COUNTY DRAINAGE DISTRICT NUMBER ONE.

Election June 9, 1922.

l Poll Book Ballots

> Filed June 10th 1922 MHChugg clark

Cache County Drainage District Number One

Special Bond Election

JUNE 9, 1922

QUESTION SUBMITTED:

"Shall negotiable coupon bonds of the Cache County Drainage District Number One, in the sum of \$125,000.00, with interest thereon not to exceed six per cent per annum, payable semi-annually, payable in not less than five years nor more than forty years after date in the manner and and form prescribed by Section 2071 of the Compiled Laws of Utah, 1917, be issued and sold for the purpose of constructing drains, drainage canals and other required improvements necessary to drain the lands within the said district."

Drainage Bonds Cache County Drainage District Number One.

Yes



Drainage Bonds
Cache County Drainage District Number One.

No



Each voter will cast his ballot by marking a cross opposite the words "YES" or "NO".

INSTRUCTIONS.

Cache County Drainage District Number One

Special Bond Election

JUNE 9, 1922

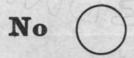
QUESTION SUBMITTED:

"Shall negotiable coupon bonds of the Cache County Drainage District Number One, in the sum of \$125,000.00, with interest thereon not to exceed six per cent per annum, payable semi-annually, payable in not less than five years nor more than forty years after date in the manner and and form prescribed by Section 2071 of the Compiled Laws of Utah, 1917, be issued and sold for the purpose of constructing drains, drainage canals and other required improvements necessary to drain the lands within the said district."

Drainage Bonds
Cache County Drainage District Number One.



Drainage Bonds
Cache County Drainage District Number One.



Each voter will cast his ballot by marking a cross opposite the words "YES" or "NO".

INSTRUCTIONS.

Cache County Drainage District Number One

Special Bond Election

JUNE 9, 1922

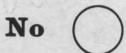
QUESTION SUBMITTED:

"Shall negotiable coupon bonds of the Cache County Drainage District Number One, in the sum of \$125,000.00, with interest thereon not to exceed six per cent per annum, payable semi-annually, payable in not less than five years nor more than forty years after date in the manner and and form prescribed by Section 2071 of the Compiled Laws of Utah, 1917, be issued and sold for the purpose of constructing drains, drainage canals and other required improvements necessary to drain the lands within the said district."

Drainage Bonds
Cache County Drainage District Number One.



Drainage Bonds
Cache County Drainage District Number One.



Each voter will cast his ballot by marking a cross opposite the words "YES" or "NO".

INSTRUCTIONS.

Cache County Drainage District Number One

Special Bond Election

JUNE 9, 1922

QUESTION SUBMITTED:

"Shall negotiable coupon bonds of the Cache County Drainage District Number One, in the sum of \$125,000.00, with interest thereon not to exceed six per cent per annum, payable semi-annually, payable in not less than five years nor more than forty years after date in the manner and and form prescribed by Section 2071 of the Compiled Laws of Utah, 1917, be issued and sold for the purpose of constructing drains, drainage canals and other required improvements necessary to drain the lands within the said district."

Drainage Bonds
Cache County Drainage District Number One.

Yes

Drainage Bonds
Cache County Drainage District Number One.

No O

Each voter will cast his ballot by marking a cross opposite the words "YES" or "NO".

INSTRUCTIONS.

Cache County Drainage District Number One

Special Bond Election

JUNE 9, 1922

QUESTION SUBMITTED:

"Shall negotiable coupon bonds of the Cache County Drainage District Number One, in the sum of \$125,000.00, with interest thereon not to exceed six per cent per annum, payable semi-annually, payable in not less than five years nor more than forty years after date in the manner and and form prescribed by Section 2071 of the Compiled Laws of Utah, 1917, be issued and sold for the purpose of constructing drains, drainage canals and other required improvements necessary to drain the lands within the said district."

Drainage Bonds
Cache County Drainage District Number One.

Yes 🔘

Drainage Bonds
Cache County Drainage District Number One.

No O

Each voter will cast his ballot by marking a cross opposite the words "YES" or "NO".

INSTRUCTIONS.

Cache County Drainage District Number One

Special Bond Election

JUNE 9, 1922

QUESTION SUBMITTED:

"Shall negotiable coupon bonds of the Cache County Drainage District Number One, in the sum of \$125,000.00, with interest thereon not to exceed six per cent per annum, payable semi-annually, payable in not less than five years nor more than forty years after date in the manner and and form prescribed by Section 2071 of the Compiled Laws of Utah, 1917, be issued and sold for the purpose of constructing drains, drainage canals and other required improvements necessary to drain the lands within the said district."

Drainage Bonds
Cache County Drainage District Number One.

Yes 💮

Drainage Bonds
Cache County Drainage District Number One.

No O

Each voter will cast his ballot by marking a cross opposite the words "YES" or "NO".

INSTRUCTIONS.

Cache County Drainage District Number One

Special Bond Election

JUNE 9, 1922

QUESTION SUBMITTED:

"Shall negotiable coupon bonds of the Cache County Drainage District Number One, in the sum of \$125,000.00, with interest thereon not to exceed six per cent per annum, payable semi-annually, payable in not less than five years nor more than forty years after date in the manner and and form prescribed by Section 2071 of the Compiled Laws of Utah, 1917, be issued and sold for the purpose of constructing drains, drainage canals and other required improvements necessary to drain the lands within the said district."

Drainage Bonds
Cache County Drainage District Number One.

Yes 🔘

Drainage Bonds
Cache County Drainage District Number One.

No O

Each voter will cast his ballot by marking a cross opposite the words "YES" or "NO".

INSTRUCTIONS.

Cache County Drainage District Number One

Special Bond Election

JUNE 9, 1922

QUESTION SUBMITTED:

"Shall negotiable coupon bonds of the Cache County Drainage District Number One, in the sum of \$125,000.00, with interest thereon not to exceed six per cent per annum, payable semi-annually, payable in not less than five years nor more than forty years after date in the manner and and form prescribed by Section 2071 of the Compiled Laws of Utah, 1917, be issued and sold for the purpose of constructing drains, drainage canals and other required improvements necessary to drain the lands within the said district."

Drainage Bonds Cache County Drainage District Number One. Yes

Drainage Bonds
Cache County Drainage District Number One.

No O

Each voter will cast his ballot by marking a cross opposite the words "YES" or "NO".

INSTRUCTIONS.

Cache County Drainage District Number One

Special Bond Election

JUNE 9, 1922

QUESTION SUBMITTED:

"Shall negotiable coupon bonds of the Cache County Drainage District Number One, in the sum of \$125,000.00, with interest thereon not to exceed six per cent per annum, payable semi-annually, payable in not less than five years nor more than forty years after date in the manner and and form prescribed by Section 2071 of the Compiled Laws of Utah, 1917, be issued and sold for the purpose of constructing drains, drainage canals and other required improvements necessary to drain the lands within the said district."

Drainage Bonds
Cache County Drainage District Number One.



Drainage Bonds
Cache County Drainage District Number One.

No C

Each voter will cast his ballot by marking a cross opposite the words "YES" or "NO".

INSTRUCTIONS.

Cache County Drainage District Number One


Special Bond Election

JUNE 9, 1922

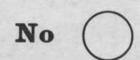
QUESTION SUBMITTED:

"Shall negotiable coupon bonds of the Cache County Drainage District Number One, in the sum of \$125,000.00, with interest thereon not to exceed six per cent per annum, payable semi-annually, payable in not less than five years nor more than forty years after date in the manner and and form prescribed by Section 2071 of the Compiled Laws of Utah, 1917, be issued and sold for the purpose of constructing drains, drainage canals and other required improvements necessary to drain the lands within the said district."

Drainage Bonds Cache County Drainage District Number One.



Drainage Bonds
Cache County Drainage District Number One.



Each voter will cast his ballot by marking a cross opposite the words "YES" or "NO".

INSTRUCTIONS.

Cache County Drainage District Number One

Special Bond Election

JUNE 9, 1922

QUESTION SUBMITTED:

"Shall negotiable coupon bonds of the Cache County Drainage District Number One, in the sum of \$125,000.00, with interest thereon not to exceed six per cent per annum, payable semi-annually, payable in not less than five years nor more than forty years after date in the manner and and form prescribed by Section 2071 of the Compiled Laws of Utah, 1917, be issued and sold for the purpose of constructing drains, drainage canals and other required improvements necessary to drain the lands within the said district."

Drainage Bonds
Cache County Drainage District Number One.

Yes (

Drainage Bonds Cache County Drainage District Number One. No O

Each voter will cast his ballot by marking a cross opposite the words "YES" or "NO".

INSTRUCTIONS.

Cache County Drainage District Number One

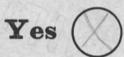
Special Bond Election

JUNE 9, 1922


QUESTION SUBMITTED:

"Shall negotiable coupon bonds of the Cache County Drainage District Number One, in the sum of \$125,000.00, with interest thereon not to exceed six per cent per annum, payable semi-annually, payable in not less than five years nor more than forty years after date in the manner and and form prescribed by Section 2071 of the Compiled Laws of Utah, 1917, be issued and sold for the purpose of constructing drains, drainage canals and other required improvements necessary to drain the lands within the said district."

Drainage Bonds Cache County Drainage District Number One.



Drainage Bonds
Cache County Drainage District Number One.



Each voter will cast his ballot by marking a cross opposite the words "YES" or "NO".

INSTRUCTIONS.



Cache County Drainage District Number One

Special Bond Election

JUNE 9, 1922

QUESTION SUBMITTED:

"Shall negotiable coupon bonds of the Cache County Drainage District Number One, in the sum of \$125,000.00, with interest thereon not to exceed six per cent per annum, payable semi-annually, payable in not less than five years nor more than forty years after date in the manner and and form prescribed by Section 2071 of the Compiled Laws of Utah, 1917, be issued and sold for the purpose of constructing drains, drainage canals and other required improvements necessary to drain the lands within the said district."

Drainage Bonds
Cache County Drainage District Number One.



Drainage Bonds
Cache County Drainage District Number One.

No O

Each voter will cast his ballot by marking a cross opposite the words "YES" or "NO".

INSTRUCTIONS.

Cache County Drainage District Number One

Special Bond Election

JUNE 9, 1922

QUESTION SUBMITTED:

"Shall negotiable coupon bonds of the Cache County Drainage District Number One, in the sum of \$125,000.00, with interest thereon not to exceed six per cent per annum, payable semi-annually, payable in not less than five years nor more than forty years after date in the manner and and form prescribed by Section 2071 of the Compiled Laws of Utah, 1917, be issued and sold for the purpose of constructing drains, drainage canals and other required improvements necessary to drain the lands within the said district."

Drainage Bonds
Cache County Drainage District Number One.

Yes 🔾

Drainage Bonds Cache County Drainage District Number One. No O

Each voter will cast his ballot by marking a cross opposite the words "YES" or "NO".

INSTRUCTIONS.

Cache County Drainage District Number One


Special Bond Election

JUNE 9, 1922


QUESTION SUBMITTED:

"Shall negotiable coupon bonds of the Cache County Drainage District Number One, in the sum of \$125,000.00, with interest thereon not to exceed six per cent per annum, payable semi-annually, payable in not less than five years nor more than forty years after date in the manner and and form prescribed by Section 2071 of the Compiled Laws of Utah, 1917, be issued and sold for the purpose of constructing drains, drainage canals and other required improvements necessary to drain the lands within the said district."

Drainage Bonds
Cache County Drainage District Number One.



Drainage Bonds
Cache County Drainage District Number One.



Each voter will cast his ballot by marking a cross opposite the words "YES" or "NO".

INSTRUCTIONS.

Cache County Drainage District Number One

Special Bond Election

JUNE 9, 1922

QUESTION SUBMITTED:

"Shall negotiable coupon bonds of the Cache County Drainage District Number One, in the sum of \$125,000.00, with interest thereon not to exceed six per cent per annum, payable semi-annually, payable in not less than five years nor more than forty years after date in the manner and and form prescribed by Section 2071 of the Compiled Laws of Utah, 1917, be issued and sold for the purpose of constructing drains, drainage canals and other required improvements necessary to drain the lands within the said district."

Drainage Bonds
Cache County Drainage District Number One.

Yes (X)

Drainage Bonds
Cache County Drainage District Number One.

No O

Each voter will cast his ballot by marking a cross opposite the words "YES" or "NO".

INSTRUCTIONS.

Cache County Drainage District Number One


Special Bond Election

JUNE 9, 1922

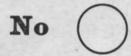
QUESTION SUBMITTED:

"Shall negotiable coupon bonds of the Cache County Drainage District Number One, in the sum of \$125,000.00, with interest thereon not to exceed six per cent per annum, payable semi-annually, payable in not less than five years nor more than forty years after date in the manner and and form prescribed by Section 2071 of the Compiled Laws of Utah, 1917, be issued and sold for the purpose of constructing drains, drainage canals and other required improvements necessary to drain the lands within the said district."

Drainage Bonds
Cache County Drainage District Number One.



Drainage Bonds
Cache County Drainage District Number One.



Each voter will cast his ballot by marking a cross opposite the words "YES" or "NO".

INSTRUCTIONS.

Cache County Drainage District Number One

Special Bond Election

JUNE 9, 1922

QUESTION SUBMITTED:

"Shall negotiable coupon bonds of the Cache County Drainage District Number One, in the sum of \$125,000.00, with interest thereon not to exceed six per cent per annum, payable semi-annually, payable in not less than five years nor more than forty years after date in the manner and and form prescribed by Section 2071 of the Compiled Laws of Utah, 1917, be issued and sold for the purpose of constructing drains, drainage canals and other required improvements necessary to drain the lands within the said district."

Drainage Bonds
Cache County Drainage District Number One.

Yes (X)

Drainage Bonds Cache County Drainage District Number One. No (

Each voter will cast his ballot by marking a cross opposite the words "YES" or "NO".

INSTRUCTIONS.

Cache County Drainage District Number One

Special Bond Election

JUNE 9, 1922

QUESTION SUBMITTED:

"Shall negotiable coupon bonds of the Cache County Drainage District Number One, in the sum of \$125,000.00, with interest thereon not to exceed six per cent per annum, payable semi-annually, payable in not less than five years nor more than forty years after date in the manner and and form prescribed by Section 2071 of the Compiled Laws of Utah, 1917, be issued and sold for the purpose of constructing drains, drainage canals and other required improvements necessary to drain the lands within the said district."

Drainage Bonds
Cache County Drainage District Number One.

Yes (X)

Drainage Bonds
Cache County Drainage District Number One.

No O

Each voter will cast his ballot by marking a cross opposite the words "YES" or "NO".

INSTRUCTIONS.

Cache County Drainage District Number One

Special Bond Election

JUNE 9, 1922

QUESTION SUBMITTED:

"Shall negotiable coupon bonds of the Cache County Drainage District Number One, in the sum of \$125,000.00, with interest thereon not to exceed six per cent per annum, payable semi-annually, payable in not less than five years nor more than forty years after date in the manner and and form prescribed by Section 2071 of the Compiled Laws of Utah, 1917, be issued and sold for the purpose of constructing drains, drainage canals and other required improvements necessary to drain the lands within the said district."

Drainage Bonds
Cache County Drainage District Number One.

Yes X

Drainage Bonds Cache County Drainage District Number One. No O

Each voter will cast his ballot by marking a cross opposite the words "YES" or "NO".

INSTRUCTIONS.

Cache County Drainage District Number One

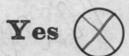
Special Bond Election

JUNE 9, 1922

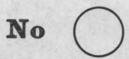
QUESTION SUBMITTED:

"Shall negotiable coupon bonds of the Cache County Drainage District Number One, in the sum of \$125,000.00, with interest thereon not to exceed six per cent per annum, payable semi-annually, payable in not less than five years nor more than forty years after date in the manner and and form prescribed by Section 2071 of the Compiled Laws of Utah, 1917, be issued and sold for the purpose of constructing drains, drainage canals and other required improvements necessary to drain the lands within the said district."

Drainage Bonds Cache County Drainage District Number One.



Drainage Bonds
Cache County Drainage District Number One.



Each voter will cast his ballot by marking a cross opposite the words "YES" or "NO".

INSTRUCTIONS.

Cache County Drainage District Number One

Special Bond Election

JUNE 9, 1922

QUESTION SUBMITTED:

"Shall negotiable coupon bonds of the Cache County Drainage District Number One, in the sum of \$125,000.00, with interest thereon not to exceed six per cent per annum, payable semi-annually, payable in not less than five years nor more than forty years after date in the manner and and form prescribed by Section 2071 of the Compiled Laws of Utah, 1917, be issued and sold for the purpose of constructing drains, drainage canals and other required improvements necessary to drain the lands within the said district."

Drainage Bonds
Cache County Drainage District Number One.

Yes

Drainage Bonds
Cache County Drainage District Number One.

No O

Each voter will cast his ballot by marking a cross opposite the words "YES" or "NO".

INSTRUCTIONS.

Cache County Drainage District Number One


Special Bond Election

JUNE 9, 1922

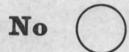
QUESTION SUBMITTED:

"Shall negotiable coupon bonds of the Cache County Drainage District Number One, in the sum of \$125,000.00, with interest thereon not to exceed six per cent per annum, payable semi-annually, payable in not less than five years nor more than forty years after date in the manner and and form prescribed by Section 2071 of the Compiled Laws of Utah, 1917, be issued and sold for the purpose of constructing drains, drainage canals and other required improvements necessary to drain the lands within the said district."

Drainage Bonds
Cache County Drainage District Number One.



Drainage Bonds
Cache County Drainage District Number One.



Each voter will cast his ballot by marking a cross opposite the words "YES" or "NO".

INSTRUCTIONS.

Cache County Drainage District Number One

Special Bond Election

JUNE 9, 1922

QUESTION SUBMITTED:

"Shall negotiable coupon bonds of the Cache County Drainage District Number One, in the sum of \$125,000.00, with interest thereon not to exceed six per cent per annum, payable semi-annually, payable in not less than five years nor more than forty years after date in the manner and and form prescribed by Section 2071 of the Compiled Laws of Utah, 1917, be issued and sold for the purpose of constructing drains, drainage canals and other required improvements necessary to drain the lands within the said district."

Drainage Bonds Cache County Drainage District Number One. Yes (

Drainage Bonds
Cache County Drainage District Number One.

No (

Each voter will cast his ballot by marking a cross opposite the words "YES" or "NO".

INSTRUCTIONS.

Cache County Drainage District Number One

Special Bond Election

JUNE 9, 1922

QUESTION SUBMITTED:

"Shall negotiable coupon bonds of the Cache County Drainage District Number One, in the sum of \$125,000.00, with interest thereon not to exceed six per cent per annum, payable semi-annually, payable in not less than five years nor more than forty years after date in the manner and and form prescribed by Section 2071 of the Compiled Laws of Utah, 1917, be issued and sold for the purpose of constructing drains, drainage canals and other required improvements necessary to drain the lands within the said district."

Drainage Bonds
Cache County Drainage District Number One.

Yes 🚫

Drainage Bonds
Cache County Drainage District Number One.

No O

Each voter will cast his ballot by marking a cross opposite the words "YES" or "NO".

INSTRUCTIONS.

Cache County Drainage District Number One

Special Bond Election

JUNE 9, 1922

QUESTION SUBMITTED:



"Shall negotiable coupon bonds of the Cache County Drainage District Number One, in the sum of \$125,000.00, with interest thereon not to exceed six per cent per annum, payable semi-annually, payable in not less than five years nor more than forty years after date in the manner and and form prescribed by Section 2071 of the Compiled Laws of Utah, 1917, be issued and sold for the purpose of constructing drains, drainage canals and other required improvements necessary to drain the lands within the said district."

Drainage Bonds
Cache County Drainage District Number One.

Yes (

Drainage Bonds Cache County Drainage District Number One. No O

Each voter will cast his ballot by marking a cross opposite the words "YES" or "NO".

INSTRUCTIONS.

Cache County Drainage District Number One

Special Bond Election

JUNE 9, 1922

QUESTION SUBMITTED:

"Shall negotiable coupon bonds of the Cache County Drainage District Number One, in the sum of \$125,000.00, with interest thereon not to exceed six per cent per annum, payable semi-annually, payable in not less than five years nor more than forty years after date in the manner and and form prescribed by Section 2071 of the Compiled Laws of Utah, 1917, be issued and sold for the purpose of constructing drains, drainage canals and other required improvements necessary to drain the lands within the said district."

Drainage Bonds Cache County Drainage District Number One. Yes

Drainage Bonds
Cache County Drainage District Number One.

No O

Each voter will cast his ballot by marking a cross opposite the words "YES" or "NO".

INSTRUCTIONS.

Cache County Drainage District Number One

Special Bond Election

JUNE 9, 1922

QUESTION SUBMITTED:

"Shall negotiable coupon bonds of the Cache County Drainage District Number One, in the sum of \$125,000.00, with interest thereon not to exceed six per cent per annum, payable semi-annually, payable in not less than five years nor more than forty years after date in the manner and and form prescribed by Section 2071 of the Compiled Laws of Utah, 1917, be issued and sold for the purpose of constructing drains, drainage canals and other required improvements necessary to drain the lands within the said district."

Drainage Bonds
Cache County Drainage District Number One.

Yes (

Drainage Bonds
Cache County Drainage District Number One.

No O

Each voter will cast his ballot by marking a cross opposite the words "YES" or "NO".

INSTRUCTIONS.

Cache County Drainage District Number One

Special Bond Election

JUNE 9, 1922

QUESTION SUBMITTED:

"Shall negotiable coupon bonds of the Cache County Drainage District Number One, in the sum of \$125,000.00, with interest thereon not to exceed six per cent per annum, payable semi-annually, payable in not less than five years nor more than forty years after date in the manner and and form prescribed by Section 2071 of the Compiled Laws of Utah, 1917, be issued and sold for the purpose of constructing drains, drainage canals and other required improvements necessary to drain the lands within the said district."

Drainage Bonds
Cache County Drainage District Number One.

Yes

Drainage Bonds Cache County Drainage District Number One. No O

Each voter will cast his ballot by marking a cross opposite the words "YES" or "NO".

INSTRUCTIONS.

Cache County Drainage District Number One

Special Bond Election

JUNE 9, 1922

QUESTION SUBMITTED:

"Shall negotiable coupon bonds of the Cache County Drainage District Number One, in the sum of \$125,000.00, with interest thereon not to exceed six per cent per annum, payable semi-annually, payable in not less than five years nor more than forty years after date in the manner and and form prescribed by Section 2071 of the Compiled Laws of Utah, 1917, be issued and sold for the purpose of constructing drains, drainage canals and other required improvements necessary to drain the lands within the said district."

Drainage Bonds
Cache County Drainage District Number One.

Yes 🚫

Drainage Bonds
Cache County Drainage District Number One.

No C

Each voter will cast his ballot by marking a cross opposite the words "YES" or "NO".

INSTRUCTIONS.

Cache County Drainage District Number One

Special Bond Election

JUNE 9, 1922

QUESTION SUBMITTED:



"Shall negotiable coupon bonds of the Cache County Drainage District Number One, in the sum of \$125,000.00, with interest thereon not to exceed six per cent per annum, payable semi-annually, payable in not less than five years nor more than forty years after date in the manner and and form prescribed by Section 2071 of the Compiled Laws of Utah, 1917, be issued and sold for the purpose of constructing drains, drainage canals and other required improvements necessary to drain the lands within the said district."

Drainage Bonds Cache County Drainage District Number One. Yes (X

Drainage Bonds
Cache County Drainage District Number One.

No (

Each voter will cast his ballot by marking a cross opposite the words "YES" or "NO".

INSTRUCTIONS.

Cache County Drainage District Number One

Special Bond Election

JUNE 9, 1922

QUESTION SUBMITTED:

"Shall negotiable coupon bonds of the Cache County Drainage District Number One, in the sum of \$125,000.00, with interest thereon not to exceed six per cent per annum, payable semi-annually, payable in not less than five years nor more than forty years after date in the manner and and form prescribed by Section 2071 of the Compiled Laws of Utah, 1917, be issued and sold for the purpose of constructing drains, drainage canals and other required improvements necessary to drain the lands within the said district."

Drainage Bonds
Cache County Drainage District Number One.

Yes

Drainage Bonds
Cache County Drainage District Number One.

No C

Each voter will cast his ballot by marking a cross opposite the words "YES" or "NO".

INSTRUCTIONS.

Cache County Drainage District Number One

Special Bond Election

JUNE 9, 1922

QUESTION SUBMITTED:

"Shall negotiable coupon bonds of the Cache County Drainage District Number One, in the sum of \$125,000.00, with interest thereon not to exceed six per cent per annum, payable semi-annually, payable in not less than five years nor more than forty years after date in the manner and and form prescribed by Section 2071 of the Compiled Laws of Utah, 1917, be issued and sold for the purpose of constructing drains, drainage canals and other required improvements necessary to drain the lands within the said district."

Drainage Bonds
Cache County Drainage District Number One.

Drainage Bonds
Cache County Drainage District Number One.

No

Each voter will cast his ballot by marking a cross opposite the words "YES" or "NO".

INSTRUCTIONS.

Cache County Drainage District Number One

Special Bond Election

JUNE 9, 1922

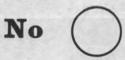
QUESTION SUBMITTED:

"Shall negotiable coupon bonds of the Cache County Drainage District Number One, in the sum of \$125,000.00, with interest thereon not to exceed six per cent per annum, payable semi-annually, payable in not less than five years nor more than forty years after date in the manner and and form prescribed by Section 2071 of the Compiled Laws of Utah, 1917, be issued and sold for the purpose of constructing drains, drainage canals and other required improvements necessary to drain the lands within the said district."

Drainage Bonds
Cache County Drainage District Number One.



Drainage Bonds
Cache County Drainage District Number One.



Each voter will cast his ballot by marking a cross opposite the words "YES" or "NO".

INSTRUCTIONS.

Cache County Drainage District Number One

Special Bond Election

JUNE 9, 1922

QUESTION SUBMITTED:

"Shall negotiable coupon bonds of the Cache County Drainage District Number One, in the sum of \$125,000.00, with interest thereon not to exceed six per cent per annum, payable semi-annually, payable in not less than five years nor more than forty years after date in the manner and and form prescribed by Section 2071 of the Compiled Laws of Utah, 1917, be issued and sold for the purpose of constructing drains, drainage canals and other required improvements necessary to drain the lands within the said district."

Drainage Bonds
Cache County Drainage District Number One.

Yes 🔘

Drainage Bonds
Cache County Drainage District Number One.

No O

Each voter will cast his ballot by marking a cross opposite the words "YES" or "NO".

INSTRUCTIONS.

Cache County Drainage District Number One

Special Bond Election

JUNE 9, 1922

QUESTION SUBMITTED:

"Shall negotiable coupon bonds of the Cache County Drainage District Number One, in the sum of \$125,000.00, with interest thereon not to exceed six per cent per annum, payable semi-annually, payable in not less than five years nor more than forty years after date in the manner and and form prescribed by Section 2071 of the Compiled Laws of Utah, 1917, be issued and sold for the purpose of constructing drains, drainage canals and other required improvements necessary to drain the lands within the said district."

Drainage Bonds
Cache County Drainage District Number One.

Yes (

Drainage Bonds Cache County Drainage District Number One. No O

Each voter will cast his ballot by marking a cross opposite the words "YES" or "NO".

INSTRUCTIONS.

Cache County Drainage District Number One

Special Bond Election

JUNE 9, 1922

QUESTION SUBMITTED:

"Shall negotiable coupon bonds of the Cache County Drainage District Number One, in the sum of \$125,000.00, with interest thereon not to exceed six per cent per annum, payable semi-annually, payable in not less than five years nor more than forty years after date in the manner and and form prescribed by Section 2071 of the Compiled Laws of Utah, 1917, be issued and sold for the purpose of constructing drains, drainage canals and other required improvements necessary to drain the lands within the said district."

Drainage Bonds
Cache County Drainage District Number One.

Yes

Drainage Bonds Cache County Drainage District Number One. No O

Each voter will cast his ballot by marking a cross opposite the words "YES" or "NO".

INSTRUCTIONS.

Cache County Drainage District Number One

Special Bond Election

JUNE 9, 1922

QUESTION SUBMITTED:

"Shall negotiable coupon bonds of the Cache County Drainage District Number One, in the sum of \$125,000.00, with interest thereon not to exceed six per cent per annum, payable semi-annually, payable in not less than five years nor more than forty years after date in the manner and and form prescribed by Section 2071 of the Compiled Laws of Utah, 1917, be issued and sold for the purpose of constructing drains, drainage canals and other required improvements necessary to drain the lands within the said district."

Drainage Bonds
Cache County Drainage District Number One.

Yes

Drainage Bonds
Cache County Drainage District Number One.

No O

Each voter will cast his ballot by marking a cross opposite the words "YES" or "NO".

INSTRUCTIONS.

Cache County Drainage District Number One


Special Bond Election

JUNE 9, 1922


QUESTION SUBMITTED:

"Shall negotiable coupon bonds of the Cache County Drainage District Number One, in the sum of \$125,000.00, with interest thereon not to exceed six per cent per annum, payable semi-annually, payable in not less than five years nor more than forty years after date in the manner and and form prescribed by Section 2071 of the Compiled Laws of Utah, 1917, be issued and sold for the purpose of constructing drains, drainage canals and other required improvements necessary to drain the lands within the said district."

Drainage Bonds
Cache County Drainage District Number One.



Drainage Bonds
Cache County Drainage District Number One.



Each voter will cast his ballot by marking a cross opposite the words "YES" or "NO".

INSTRUCTIONS.

Cache County Drainage District Number One

Special Bond Election

JUNE 9, 1922

QUESTION SUBMITTED:

"Shall negotiable coupon bonds of the Cache County Drainage District Number One, in the sum of \$125,000.00, with interest thereon not to exceed six per cent per annum, payable semi-annually, payable in not less than five years nor more than forty years after date in the manner and and form prescribed by Section 2071 of the Compiled Laws of Utah, 1917, be issued and sold for the purpose of constructing drains, drainage canals and other required improvements necessary to drain the lands within the said district."

Drainage Bonds
Cache County Drainage District Number One.

Yes (

Drainage Bonds
Cache County Drainage District Number One.

No ①

Each voter will cast his ballot by marking a cross opposite the words "YES" or "NO".

INSTRUCTIONS.

Cache County Drainage District Number One

Special Bond Election

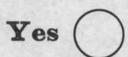
JUNE 9, 1922



QUESTION SUBMITTED:

"Shall negotiable coupon bonds of the Cache County Drainage District Number One, in the sum of \$125,000.00, with interest thereon not to exceed six per cent per annum, payable semi-annually, payable in not less than five years nor more than forty years after date in the manner and and form prescribed by Section 2071 of the Compiled Laws of Utah, 1917, be issued and sold for the purpose of constructing drains, drainage canals and other required improvements necessary to drain the lands within the said district."

Drainage Bonds
Cache County Drainage District Number One.



Drainage Bonds Cache County Drainage District Number One.



Each voter will cast his ballot by marking a cross opposite the words "YES" or "NO".

INSTRUCTIONS.

Cache County Drainage District Number One

Special Bond Election

JUNE 9, 1922

QUESTION SUBMITTED:

"Shall negotiable coupon bonds of the Cache County Drainage District Number One, in the sum of \$125,000.00, with interest thereon not to exceed six per cent per annum, payable semi-annually, payable in not less than five years nor more than forty years after date in the manner and and form prescribed by Section 2071 of the Compiled Laws of Utah, 1917, be issued and sold for the purpose of constructing drains, drainage canals and other required improvements necessary to drain the lands within the said district."

Drainage Bonds
Cache County Drainage District Number One.

Yes

Drainage Bonds
Cache County Drainage District Number One.

No (+)

Each voter will cast his ballot by marking a cross opposite the words "YES" or "NO".

INSTRUCTIONS.

Cache County Drainage District Number One

Special Bond Election

JUNE 9, 1922

QUESTION SUBMITTED:

"Shall negotiable coupon bonds of the Cache County Drainage District Number One, in the sum of \$125,000.00, with interest thereon not to exceed six per cent per annum, payable semi-annually, payable in not less than five years nor more than forty years after date in the manner and and form prescribed by Section 2071 of the Compiled Laws of Utah, 1917, be issued and sold for the purpose of constructing drains, drainage canals and other required improvements necessary to drain the lands within the said district."

Drainage Bonds
Cache County Drainage District Number One.

Yes

Drainage Bonds
Cache County Drainage District Number One.

No O

Each voter will cast his ballot by marking a cross opposite the words "YES" or "NO".

INSTRUCTIONS.

Cache County Drainage District Number One

Special Bond Election

JUNE 9, 1922

QUESTION SUBMITTED:

"Shall negotiable coupon bonds of the Cache County Drainage District Number One, in the sum of \$125,000.00, with interest thereon not to exceed six per cent per annum, payable semi-annually, payable in not less than five years nor more than forty years after date in the manner and and form prescribed by Section 2071 of the Compiled Laws of Utah, 1917, be issued and sold for the purpose of constructing drains, drainage canals and other required improvements necessary to drain the lands within the said district."

Drainage Bonds
Cache County Drainage District Number One.

Yes (

Drainage Bonds Cache County Drainage District Number One. No 🕢

Each voter will cast his ballot by marking a cross opposite the words "YES" or "NO".

INSTRUCTIONS.

Cache County Drainage District Number One

Special Bond Election

JUNE 9, 1922

QUESTION SUBMITTED:

"Shall negotiable coupon bonds of the Cache County Drainage District Number One, in the sum of \$125,000.00, with interest thereon not to exceed six per cent per annum, payable semi-annually, payable in not less than five years nor more than forty years after date in the manner and and form prescribed by Section 2071 of the Compiled Laws of Utah, 1917, be issued and sold for the purpose of constructing drains, drainage canals and other required improvements necessary to drain the lands within the said district."

Drainage Bonds Cache County Drainage District Number One. Yes

Drainage Bonds Cache County Drainage District Number One. No X

Each voter will cast his ballot by marking a cross opposite the words "YES" or "NO".

INSTRUCTIONS.

Cache County Drainage District Number One

Special Bond Election

JUNE 9, 1922

QUESTION SUBMITTED:

"Shall negotiable coupon bonds of the Cache County Drainage District Number One, in the sum of \$125,000.00, with interest thereon not to exceed six per cent per annum, payable semi-annually, payable in not less than five years nor more than forty years after date in the manner and and form prescribed by Section 2071 of the Compiled Laws of Utah, 1917, be issued and sold for the purpose of constructing drains, drainage canals and other required improvements necessary to drain the lands within the said district."

Drainage Bonds Cache County Drainage District Number One. Yes (

Drainage Bonds Cache County Drainage District Number One.



Each voter will cast his ballot by marking a cross opposite the words "YES" or "NO".

INSTRUCTIONS.

Cache County Drainage District Number One

Special Bond Election

JUNE 9, 1922

QUESTION SUBMITTED:

"Shall negotiable coupon bonds of the Cache County Drainage District Number One, in the sum of \$125,000.00, with interest thereon not to exceed six per cent per annum, payable semi-annually, payable in not less than five years nor more than forty years after date in the manner and and form prescribed by Section 2071 of the Compiled Laws of Utah, 1917, be issued and sold for the purpose of constructing drains, drainage canals and other required improvements necessary to drain the lands within the said district."

Drainage Bonds
Cache County Drainage District Number One.

Yes (

Drainage Bonds
Cache County Drainage District Number One.

No &

Each voter will cast his ballot by marking a cross opposite the words "YES" or "NO".

INSTRUCTIONS.

Cache County Drainage District Number One

Special Bond Election
JUNE 9, 1922

QUESTION SUBMITTED:

"Shall negotiable coupon bonds of the Cache County Drainage District Number One, in the sum of \$125,000.00, with interest thereon not to exceed six per cent per annum, payable semi-annually, payable in not less than five years nor more than forty years after date in the manner and and form prescribed by Section 2071 of the Compiled Laws of Utah, 1917, be issued and sold for the purpose of constructing drains, drainage canals and other required improvements necessary to drain the lands within the said district."

Drainage Bonds
Cache County Drainage District Number One.

Yes (

Drainage Bonds Cache County Drainage District Number One. No S

Each voter will cast his ballot by marking a cross opposite the words "YES" or "NO".

INSTRUCTIONS.

Cache County Drainage District Number One

Special Bond Election

JUNE 9, 1922

QUESTION SUBMITTED:

"Shall negotiable coupon bonds of the Cache County Drainage District Number One, in the sum of \$125,000.00, with interest thereon not to exceed six per cent per annum, payable semi-annually, payable in not less than five years nor more than forty years after date in the manner and and form prescribed by Section 2071 of the Compiled Laws of Utah, 1917, be issued and sold for the purpose of constructing drains, drainage canals and other required improvements necessary to drain the lands within the said district."

Drainage Bonds
Cache County Drainage District Number One.

Yes (

Drainage Bonds
Cache County Drainage District Number One.

No 🛇

Each voter will cast his ballot by marking a cross opposite the words "YES" or "NO".

INSTRUCTIONS.

Cache County Drainage District Number One

Special Bond Election

JUNE 9, 1922

QUESTION SUBMITTED:

"Shall negotiable coupon bonds of the Cache County Drainage District Number One, in the sum of \$125,000.00, with interest thereon not to exceed six per cent per annum, payable semi-annually, payable in not less than five years nor more than forty years after date in the manner and and form prescribed by Section 2071 of the Compiled Laws of Utah, 1917, be issued and sold for the purpose of constructing drains, drainage canals and other required improvements necessary to drain the lands within the said district."

Drainage Bonds
Cache County Drainage District Number One.

Yes

Drainage Bonds
Cache County Drainage District Number One.

No (+

Each voter will cast his ballot by marking a cross opposite the words "YES" or "NO".

INSTRUCTIONS.

Cache County Drainage District Number One

Special Bond Election

JUNE 9, 1922

QUESTION SUBMITTED:

"Shall negotiable coupon bonds of the Cache County Drainage District Number One, in the sum of \$125,000.00, with interest thereon not to exceed six per cent per annum, payable semi-annually, payable in not less than five years nor more than forty years after date in the manner and and form prescribed by Section 2071 of the Compiled Laws of Utah, 1917, be issued and sold for the purpose of constructing drains, drainage canals and other required improvements necessary to drain the lands within the said district."

Drainage Bonds
Cache County Drainage District Number One.

Yes 🔘

Drainage Bonds
Cache County Drainage District Number One.

No (+)

Each voter will cast his ballot by marking a cross opposite the words "YES" or "NO".

INSTRUCTIONS.

Cache County Drainage District Number One

Special Bond Election

JUNE 9, 1922

QUESTION SUBMITTED:

"Shall negotiable coupon bonds of the Cache County Drainage District Number One, in the sum of \$125,000.00, with interest thereon not to exceed six per cent per annum, payable semi-annually, payable in not less than five years nor more than forty years after date in the manner and and form prescribed by Section 2071 of the Compiled Laws of Utah, 1917, be issued and sold for the purpose of constructing drains, drainage canals and other required improvements necessary to drain the lands within the said district."

Drainage Bonds
Cache County Drainage District Number One.

Yes (

Drainage Bonds
Cache County Drainage District Number One.

No (

Each voter will cast his ballot by marking a cross opposite the words "YES" or "NO".

INSTRUCTIONS.

Cache County Drainage District Number One

Special Bond Election

JUNE 9, 1922

X


QUESTION SUBMITTED:

"Shall negotiable coupon bonds of the Cache County Drainage District Number One, in the sum of \$125,000.00, with interest thereon not to exceed six per cent per annum, payable semi-annually, payable in not less than five years nor more than forty years after date in the manner and and form prescribed by Section 2071 of the Compiled Laws of Utah, 1917, be issued and sold for the purpose of constructing drains, drainage canals and other required improvements necessary to drain the lands within the said district."

Drainage Bonds
Cache County Drainage District Number One.



Drainage Bonds Cache County Drainage District Number One.



Each voter will cast his ballot by marking a cross opposite the words "YES" or "NO".

INSTRUCTIONS.

Cache County Drainage District Number One

Special Bond Election

JUNE 9, 1922

X

QUESTION SUBMITTED:

"Shall negotiable coupon bonds of the Cache County Drainage District Number One, in the sum of \$125,000.00, with interest thereon not to exceed six per cent per annum, payable semi-annually, payable in not less than five years nor more than forty years after date in the manner and and form prescribed by Section 2071 of the Compiled Laws of Utah, 1917, be issued and sold for the purpose of constructing drains, drainage canals and other required improvements necessary to drain the lands within the said district."

Drainage Bonds
Cache County Drainage District Number One.



Drainage Bonds
Cache County Drainage District Number One.



Each voter will cast his ballot by marking a cross opposite the words "YES" or "NO".

INSTRUCTIONS.

Cache County Drainage District Number One

Special Bond Election

JUNE 9, 1922

QUESTION SUBMITTED:

"Shall negotiable coupon bonds of the Cache County Drainage District Number One, in the sum of \$125,000.00, with interest thereon not to exceed six per cent per annum, payable semi-annually, payable in not less than five years nor more than forty years after date in the manner and and form prescribed by Section 2071 of the Compiled Laws of Utah, 1917, be issued and sold for the purpose of constructing drains, drainage canals and other required improvements necessary to drain the lands within the said district."

Drainage Bonds
Cache County Drainage District Number One.

Yes (

Drainage Bonds Cache County Drainage District Number One. No O

Each voter will cast his ballot by marking a cross opposite the words "YES" or "NO".

INSTRUCTIONS.

Cache County Drainage District Number One

Special Bond Election

JUNE 9, 1922

QUESTION SUBMITTED:

"Shall negotiable coupon bonds of the Cache County Drainage District Number One, in the sum of \$125,000.00, with interest thereon not to exceed six per cent per annum, payable semi-annually, payable in not less than five years nor more than forty years after date in the manner and and form prescribed by Section 2071 of the Compiled Laws of Utah, 1917, be issued and sold for the purpose of constructing drains, drainage canals and other required improvements necessary to drain the lands within the said district."

Drainage Bonds
Cache County Drainage District Number One.

Yes

Drainage Bonds
Cache County Drainage District Number One.

No 🚫

Each voter will cast his ballot by marking a cross opposite the words "YES" or "NO".

INSTRUCTIONS.

Cache County Drainage District Number One

Special Bond Election

JUNE 9, 1922

QUESTION SUBMITTED:

"Shall negotiable coupon bonds of the Cache County Drainage District Number One, in the sum of \$125,000.00, with interest thereon not to exceed six per cent per annum, payable semi-annually, payable in not less than five years nor more than forty years after date in the manner and and form prescribed by Section 2071 of the Compiled Laws of Utah, 1917, be issued and sold for the purpose of constructing drains, drainage canals and other required improvements necessary to drain the lands within the said district."

Drainage Bonds
Cache County Drainage District Number One.

Yes (

Drainage Bonds
Cache County Drainage District Number One.

No (X)

Each voter will cast his ballot by marking a cross opposite the words "YES" or "NO".

INSTRUCTIONS.

Cache County Drainage District Number One

Special Bond Election

JUNE 9, 1922

QUESTION SUBMITTED:

"Shall negotiable coupon bonds of the Cache County Drainage District Number One, in the sum of \$125,000.00, with interest thereon not to exceed six per cent per annum, payable semi-annually, payable in not less than five years nor more than forty years after date in the manner and and form prescribed by Section 2071 of the Compiled Laws of Utah, 1917, be issued and sold for the purpose of constructing drains, drainage canals and other required improvements necessary to drain the lands within the said district."

Drainage Bonds Cache County Drainage District Number One. Yes (

Drainage Bonds Cache County Drainage District Number One. No 🚫

Each voter will cast his ballot by marking a cross opposite the words "YES" or "NO".

INSTRUCTIONS.

Cache County Drainage District Number One

Special Bond Election


JUNE 9, 1922



QUESTION SUBMITTED:

"Shall negotiable coupon bonds of the Cache County Drainage District Number One, in the sum of \$125,000.00, with interest thereon not to exceed six per cent per annum, payable semi-annually, payable in not less than five years nor more than forty years after date in the manner and and form prescribed by Section 2071 of the Compiled Laws of Utah, 1917, be issued and sold for the purpose of constructing drains, drainage canals and other required improvements necessary to drain the lands within the said district."

Drainage Bonds
Cache County Drainage District Number One.



Drainage Bonds Cache County Drainage District Number One.



Each voter will cast his ballot by marking a cross opposite the words "YES" or "NO".

INSTRUCTIONS.

Cache County Drainage District Number One

Special Bond Election

JUNE 9, 1922



QUESTION SUBMITTED:

"Shall negotiable coupon bonds of the Cache County Drainage District Number One, in the sum of \$125,000.00, with interest thereon not to exceed six per cent per annum, payable semi-annually, payable in not less than five years nor more than forty years after date in the manner and and form prescribed by Section 2071 of the Compiled Laws of Utah, 1917, be issued and sold for the purpose of constructing drains, drainage canals and other required improvements necessary to drain the lands within the said district."

Drainage Bonds Cache County Drainage District Number One. Yes (

Drainage Bonds
Cache County Drainage District Number One.

No O

Each voter will cast his ballot by marking a cross opposite the words "YES" or "NO".

INSTRUCTIONS.

Cache County Drainage District Number One

Special Bond Election

JUNE 9, 1922

*

QUESTION SUBMITTED:

"Shall negotiable coupon bonds of the Cache County Drainage District Number One, in the sum of \$125,000.00, with interest thereon not to exceed six per cent per annum, payable semi-annually, payable in not less than five years nor more than forty years after date in the manner and and form prescribed by Section 2071 of the Compiled Laws of Utah, 1917, be issued and sold for the purpose of constructing drains, drainage canals and other required improvements necessary to drain the lands within the said district."

Drainage Bonds
Cache County Drainage District Number One.

Yes (

Drainage Bonds
Cache County Drainage District Number One.

No Q

Each voter will cast his ballot by marking a cross opposite the words "YES" or "NO".

INSTRUCTIONS.

Cache County Drainage District Number One

Special Bond Election

JUNE 9, 1922

QUESTION SUBMITTED:

"Shall negotiable coupon bonds of the Cache County Drainage District Number One, in the sum of \$125,000.00, with interest thereon not to exceed six per cent per annum, payable semi-annually, payable in not less than five years nor more than forty years after date in the manner and and form prescribed by Section 2071 of the Compiled Laws of Utah, 1917, be issued and sold for the purpose of constructing drains, drainage canals and other required improvements necessary to drain the lands within the said district."

Drainage Bonds
Cache County Drainage District Number One.

Yes (

Drainage Bonds
Cache County Drainage District Number One.

No A

Each voter will cast his ballot by marking a cross opposite the words "YES" or "NO".

INSTRUCTIONS.

Cache County Drainage District Number One

Special Bond Election

JUNE 9, 1922

QUESTION SUBMITTED:

"Shall negotiable coupon bonds of the Cache County Drainage District Number One, in the sum of \$125,000.00, with interest thereon not to exceed six per cent per annum, payable semi-annually, payable in not less than five years nor more than forty years after date in the manner and and form prescribed by Section 2071 of the Compiled Laws of Utah, 1917, be issued and sold for the purpose of constructing drains, drainage canals and other required improvements necessary to drain the lands within the said district."

Drainage Bonds
Cache County Drainage District Number One.

Yes (

Drainage Bonds
Cache County Drainage District Number One.

No ①

Each voter will cast his ballot by marking a cross opposite the words "YES" or "NO".

INSTRUCTIONS.

Cache County Drainage District Number One

Special Bond Election

JUNE 9, 1922



QUESTION SUBMITTED:

"Shall negotiable coupon bonds of the Cache County Drainage District Number One, in the sum of \$125,000.00, with interest thereon not to exceed six per cent per annum, payable semi-annually, payable in not less than five years nor more than forty years after date in the manner and and form prescribed by Section 2071 of the Compiled Laws of Utah, 1917, be issued and sold for the purpose of constructing drains, drainage canals and other required improvements necessary to drain the lands within the said district."

Drainage Bonds
Cache County Drainage District Number One.

Yes (

Drainage Bonds
Cache County Drainage District Number One.

No X

Each voter will cast his ballot by marking a cross opposite the words "YES" or "NO".

INSTRUCTIONS.

Cache County Drainage District Number One

Special Bond Election

JUNE 9, 1922

QUESTION SUBMITTED:

"Shall negotiable coupon bonds of the Cache County Drainage District Number One, in the sum of \$125,000.00, with interest thereon not to exceed six per cent per annum, payable semi-annually, payable in not less than five years nor more than forty years after date in the manner and and form prescribed by Section 2071 of the Compiled Laws of Utah, 1917, be issued and sold for the purpose of constructing drains, drainage canals and other required improvements necessary to drain the lands within the said district."

Drainage Bonds
Cache County Drainage District Number One.

Yes (

Drainage Bonds
Cache County Drainage District Number One.

No

Each voter will cast his ballot by marking a cross opposite the words "YES" or "NO".

INSTRUCTIONS.

Cache County Drainage District Number One

Special Bond Election

JUNE 9, 1922

QUESTION SUBMITTED:

"Shall negotiable coupon bonds of the Cache County Drainage District Number One, in the sum of \$125,000.00, with interest thereon not to exceed six per cent per annum, payable semi-annually, payable in not less than five years nor more than forty years after date in the manner and and form prescribed by Section 2071 of the Compiled Laws of Utah, 1917, be issued and sold for the purpose of constructing drains, drainage canals and other required improvements necessary to drain the lands within the said district."

Drainage Bonds
Cache County Drainage District Number One.

Yes 🔘

Drainage Bonds
Cache County Drainage District Number One.

No F

Each voter will cast his ballot by marking a cross opposite the words "YES" or "NO".

INSTRUCTIONS.

Cache County Drainage District Number One

Special Bond Election


JUNE 9, 1922



QUESTION SUBMITTED:

"Shall negotiable coupon bonds of the Cache County Drainage District Number One, in the sum of \$125,000.00, with interest thereon not to exceed six per cent per annum, payable semi-annually, payable in not less than five years nor more than forty years after date in the manner and and form prescribed by Section 2071 of the Compiled Laws of Utah, 1917, be issued and sold for the purpose of constructing drains, drainage canals and other required improvements necessary to drain the lands within the said district."

Drainage Bonds
Cache County Drainage District Number One.



Drainage Bonds Cache County Drainage District Number One.



Each voter will cast his ballot by marking a cross opposite the words "YES" or "NO".

INSTRUCTIONS.

Cache County Drainage District Number One

Special Bond Election

JUNE 9, 1922

QUESTION SUBMITTED:

"Shall negotiable coupon bonds of the Cache County Drainage District Number One, in the sum of \$125,000.00, with interest thereon not to exceed six per cent per annum, payable semi-annually, payable in not less than five years nor more than forty years after date in the manner and and form prescribed by Section 2071 of the Compiled Laws of Utah, 1917, be issued and sold for the purpose of constructing drains, drainage canals and other required improvements necessary to drain the lands within the said district."

Drainage Bonds
Cache County Drainage District Number One.

Yes (

Drainage Bonds
Cache County Drainage District Number One.

No O

Each voter will cast his ballot by marking a cross opposite the words "YES" or "NO".

INSTRUCTIONS

Cache County Drainage District Number One

Special Bond Election

JUNE 9, 1922

QUESTION SUBMITTED:

"Shall negotiable coupon bonds of the Cache County Drainage District Number One, in the sum of \$125,000.00, with interest thereon not to exceed six per cent per annum, payable semi-annually, payable in not less than five years nor more than forty years after date in the manner and and form prescribed by Section 2071 of the Compiled Laws of Utah, 1917, be issued and sold for the purpose of constructing drains, drainage canals and other required improvements necessary to drain the lands within the said district."

Drainage Bonds
Cache County Drainage District Number One.

Yes

Drainage Bonds
Cache County Drainage District Number One.

No O

Each voter will cast his ballot by marking a cross opposite the words "YES" or "NO".

INSTRUCTIONS.

Cache County Drainage District Number One

Special Bond Election

JUNE 9, 1922

QUESTION SUBMITTED:

"Shall negotiable coupon bonds of the Cache County Drainage District Number One, in the sum of \$125,000.00, with interest thereon not to exceed six per cent per annum, payable semi-annually, payable in not less than five years nor more than forty years after date in the manner and and form prescribed by Section 2071 of the Compiled Laws of Utah, 1917, be issued and sold for the purpose of constructing drains, drainage canals and other required improvements necessary to drain the lands within the said district."

Drainage Bonds
Cache County Drainage District Number One.

Yes 🔘

Drainage Bonds Cache County Drainage District Number One. No O

Each voter will cast his ballot by marking a cross opposite the words "YES" or "NO".

INSTRUCTIONS.

Cache County Drainage District Number One

Special Bond Election

JUNE 9, 1922

QUESTION SUBMITTED:

"Shall negotiable coupon bonds of the Cache County Drainage District Number One, in the sum of \$125,000.00, with interest thereon not to exceed six per cent per annum, payable semi-annually, payable in not less than five years nor more than forty years after date in the manner and and form prescribed by Section 2071 of the Compiled Laws of Utah, 1917, be issued and sold for the purpose of constructing drains, drainage canals and other required improvements necessary to drain the lands within the said district."

Drainage Bonds
Cache County Drainage District Number One.

Yes (

Drainage Bonds
Cache County Drainage District Number One.

No 🚫

Each voter will cast his ballot by marking a cross opposite the words "YES" or "NO".

INSTRUCTIONS

Cache County Drainage District Number One

Special Bond Election

JUNE 9, 1922

QUESTION SUBMITTED:

"Shall negotiable coupon bonds of the Cache County Drainage District Number One, in the sum of \$125,000.00, with interest thereon not to exceed six per cent per annum, payable semi-annually, payable in not less than five years nor more than forty years after date in the manner and and form prescribed by Section 2071 of the Compiled Laws of Utah, 1917, be issued and sold for the purpose of constructing drains, drainage canals and other required improvements necessary to drain the lands within the said district."

Drainage Bonds
Cache County Drainage District Number One.

Yes

Drainage Bonds Cache County Drainage District Number One. No (

Each voter will cast his ballot by marking a cross opposite the words "YES" or "NO".

INSTRUCTIONS.

Cache County Drainage District Number One

Special Bond Election

JUNE 9, 1922

QUESTION SUBMITTED:

"Shall negotiable coupon bonds of the Cache County Drainage District Number One, in the sum of \$125,000.00, with interest thereon not to exceed six per cent per annum, payable semi-annually, payable in not less than five years nor more than forty years after date in the manner and and form prescribed by Section 2071 of the Compiled Laws of Utah, 1917, be issued and sold for the purpose of constructing drains, drainage canals and other required improvements necessary to drain the lands within the said district."

Drainage Bonds
Cache County Drainage District Number One.

Yes O

Drainage Bonds Cache County Drainage District Number One. No 🚫

Each voter will cast his ballot by marking a cross opposite the words "YES" or "NO".

INSTRUCTIONS.

Cache County Drainage District Number One

Special Bond Election

JUNE 9, 1922

QUESTION SUBMITTED:

"Shall negotiable coupon bonds of the Cache County Drainage District Number One, in the sum of \$125,000.00, with interest thereon not to exceed six per cent per annum, payable semi-annually, payable in not less than five years nor more than forty years after date in the manner and and form prescribed by Section 2071 of the Compiled Laws of Utah, 1917, be issued and sold for the purpose of constructing drains, drainage canals and other required improvements necessary to drain the lands within the said district."

Drainage Bonds
Cache County Drainage District Number One.

Yes (

Drainage Bonds
Cache County Drainage District Number One.

No (+

Each voter will cast his ballot by marking a cross opposite the words "YES" or "NO".

INSTRUCTIONS.

Cache County Drainage District Number One

Special Bond Election

JUNE 9, 1922

QUESTION SUBMITTED:

"Shall negotiable coupon bonds of the Cache County Drainage District Number One, in the sum of \$125,000.00, with interest thereon not to exceed six per cent per annum, payable semi-annually, payable in not less than five years nor more than forty years after date in the manner and and form prescribed by Section 2071 of the Compiled Laws of Utah, 1917, be issued and sold for the purpose of constructing drains, drainage canals and other required improvements necessary to drain the lands within the said district."

Drainage Bonds Cache County Drainage District Number One. Yes (

Drainage Bonds
Cache County Drainage District Number One.

No 🚫

Each voter will cast his ballot by marking a cross opposite the words "YES" or "NO".

INSTRUCTIONS.

Cache County Drainage District Number One

Special Bond Election

JUNE 9, 1922

QUESTION SUBMITTED:

"Shall negotiable coupon bonds of the Cache County Drainage District Number One, in the sum of \$125,000.00, with interest thereon not to exceed six per cent per annum, payable semi-annually, payable in not less than five years nor more than forty years after date in the manner and and form prescribed by Section 2071 of the Compiled Laws of Utah, 1917, be issued and sold for the purpose of constructing drains, drainage canals and other required improvements necessary to drain the lands within the said district."

Drainage Bonds
Cache County Drainage District Number One.

Yes

Drainage Bonds Cache County Drainage District Number One. No 🚫

Each voter will cast his ballot by marking a cross opposite the words "YES" or "NO".

INSTRUCTIONS.

Cache County Drainage District Number One

Special Bond Election

JUNE 9, 1922

QUESTION SUBMITTED:

"Shall negotiable coupon bonds of the Cache County Drainage District Number One, in the sum of \$125,000.00, with interest thereon not to exceed six per cent per annum, payable semi-annually, payable in not less than five years nor more than forty years after date in the manner and and form prescribed by Section 2071 of the Compiled Laws of Utah, 1917, be issued and sold for the purpose of constructing drains, drainage canals and other required improvements necessary to drain the lands within the said district."

Drainage Bonds
Cache County Drainage District Number One.

Yes (

Drainage Bonds
Cache County Drainage District Number One.

No (

Each voter will cast his ballot by marking a cross opposite the words "YES" or "NO".

INSTRUCTIONS.

Cache County Drainage District Number One

Special Bond Election

JUNE 9, 1922

QUESTION SUBMITTED:

"Shall negotiable coupon bonds of the Cache County Drainage District Number One, in the sum of \$125,000.00, with interest thereon not to exceed six per cent per annum, payable semi-annually, payable in not less than five years nor more than forty years after date in the manner and and form prescribed by Section 2071 of the Compiled Laws of Utah, 1917, be issued and sold for the purpose of constructing drains, drainage canals and other required improvements necessary to drain the lands within the said district."

Drainage Bonds
Cache County Drainage District Number One.

Yes

Drainage Bonds
Cache County Drainage District Number One.

No X

Each voter will cast his ballot by marking a cross opposite the words "YES" or "NO".

INSTRUCTIONS.

Cache County Drainage District Number One

Special Bond Election

JUNE 9, 1922

QUESTION SUBMITTED:

"Shall negotiable coupon bonds of the Cache County Drainage District Number One, in the sum of \$125,000.00, with interest thereon not to exceed six per cent per annum, payable semi-annually, payable in not less than five years nor more than forty years after date in the manner and and form prescribed by Section 2071 of the Compiled Laws of Utah, 1917, be issued and sold for the purpose of constructing drains, drainage canals and other required improvements necessary to drain the lands within the said district."



Drainage Bonds Cache County Drainage District Number One. Yes (

Drainage Bonds Cache County Drainage District Number One. No 🚫

Each voter will cast his ballot by marking a cross opposite the words "YES" or "NO".

INSTRUCTIONS.

Cache County Drainage District Number One

Special Bond Election

JUNE 9, 1922

QUESTION SUBMITTED:

"Shall negotiable coupon bonds of the Cache County Drainage District Number One, in the sum of \$125,000.00, with interest thereon not to exceed six per cent per annum, payable semi-annually, payable in not less than five years nor more than forty years after date in the manner and and form prescribed by Section 2071 of the Compiled Laws of Utah, 1917, be issued and sold for the purpose of constructing drains, drainage canals and other required improvements necessary to drain the lands within the said district."

Drainage Bonds
Cache County Drainage District Number One.

Yes (

Drainage Bonds
Cache County Drainage District Number One.

No (+

Each voter will cast his ballot by marking a cross opposite the words "YES" or "NO".

INSTRUCTIONS.

Cache Co Drawage Destreet # I

Defendant

FIRST DISTRICT COURT

| CACHE COUNTY, STATE OF UTAH. | | | | | | |
|------------------------------|----------------|-----------|--|----------|-----|-------------|
| DAT Month | E LOANE Day | Year Year | PARTY BORROWING PAPERS | Month DA | Day | NED Year |
| | | | Leteton of Supervisors Le | sort | | |
| 1. | | | | al. | , | |
| Law. | 5 | 1931 | The state of the s | // | 8 | 7 |
| Wec. | 29 | 39 | Jesse J. With H.K. | 4 | 6 | 4-0 |
| | - | SSERVER | The state of the s | | | |